

Okeanos Explorer ROV Dive Summary

Dive Information

General Location	80"W 79"W 78"W 77"W 76"W 75"W 74"W 73"W 72"W 71"W 70"W
Мар	Cean Exploration and Research
	N-BE
	Dive 18
	Norfolk, VA
	N-9e
	N-SE
	H-M-
	Net 0 25 50 Nautical Miles
	80 [°] W 79 [°] W 78 [°] W 77 [°] W 76 [°] W 75 [°] W 74 [°] W 73 [°] W 72 [°] W 71 [°] W 70 [°] W
General Area Descriptor	U.S. Mid-Atlantic, Frank R. Lautenberg Deep Sea Coral Protection Area
Site Name	Baltimore Canyon
Science Team Leads	Amy Wagner (CSUS) and Alexis Weinnig (Temple)
Expedition Coordinator	Kasey Cantwell (NOAA-OER)
ROV Dive Supervisor	Chris Ritter (GFOE)
Mapping Lead	Shannon Hoy (NOAA-OER)

ROV Dive Name

Cruise	EX1903L2
Dive Number	Dive 18

Equipment Deployed

ROV	Deep Discoverer			
Camera Platform	Seirios			
	✓ CTD	✓ Depth	✓ Altitude	
ROV	✓ Scanning Sonar	✓ USBL Position	✓ Heading	
Measurements	✓ Pitch	✓ Roll	✓ HD Camera 1	
	✔HD Camera 2	✓ Low Res Cam 1	✓ Low Res Cam 2	
	✓ Low Res Cam 3	✓ Low Res Cam 4	✓ Low Res Cam 5	
Equipment Malfunctions				
ROV Dive Summary Data (from	Dive Summary: EX1	903L2_DIVE18		
Processed ROV)	^^^^^		лллллл	
	In Water:	2019-07-10T12:21:11.06335	0	
	38°	, 7.577' N ; 73°, 50.873' W		
	On Bottom:	2019-07-10T13:19:06.79129	2	
	38°, 7.497' N ; 73°, 50.779' W			
	Off Bottom:	2019-07-10T20:11:14.77887	3	
	38°, 7.229' N ; 73°, 50.964' W			
	Out Water:	2019-07-10T20:40:18.30118	8	
	38°	, 7.128' N ; 73°, 50.773' W		
	Dive duration:	8:19:7		
	Bottom Time:	6:52:7		
	Max. depth:	770.0 m		
Special Notes				



Scientists Involved (provide name, affiliation, email)

First Name	Last Name	Affiliation	Email
Leslie	Sautter	sautterl@cofc.edu	College of Charleston
Sandra	Brooke	sbrooke@fsu.edu	Florida State University
David	Stevenson	david.stevenson@noaa.gov	NOAA/NMFS/GARFO
Nancy	Prouty		USGS
Stephanie	Bush	stephalopod@gmail.com; bushsl@si.edu	Smithsonian Institution NMNH
Lisa	Levin	llevin@ucsd.edu	Scripps Institution of Oceanography
Tamara	Frank	tfrank1@nova.edu	Nova Southeastern University
Bradley	Stevens	bgstevens@umes.edu	University of Maryland Eastern Shore
Mark	Mueller	mark.mueller@boem.gov	BOEM
Michael	Rhode	rhodemichael@hotmail.com	ECS
Jason	Chaytor	jchaytor@usgs.gov	USGS
Joana	Xavier	joanarxavier@gmail.com	CIIMAR, University of Porto, Portugal
Luke	McCartin	Imccartin@whoi.edu	WHOI
Santiago	Herrera	sherrera@alum.mit.edu; sah516@lehigh.edu	Lehigh University
Upasana	Ganguly	upasana.ganguly1@gmail.c om	University of Louisiana at Lafayette
Carolyn	Ruppel	cruppel@usgs.gov	USGS
Janessy	Frometa	janessy.frometa@noaa.gov	NOAA Deep Coral Ecology Lab
Jay	Lunden	jlunden@temple.edu	Temple University
Lauren	Walling	lauren.walling1@louisiana.e du	University of Louisiana at Lafayette
Mary	Wicksten	m-wicksten@tamu.edu	Texas A&M University
Cheryl	Morrison	cmorrison@usgs.gov	U.S. Geological Survey
Erin	Easton	erin.easton@utrgv.edu	University of Texas Rio Grande Valley
Jenna	Hill	jhill@usgs.gov	USGS
Ryan	Gasbarro	tuj64508@temple.edu	Temple University
Herbert	Leavitt	herbert.leavitt@noaa.gov	NOAA Office of Ocean Exploration and Research (OER Hollings Scholar)
Jill	Bourque	jbourque@usgs.gov	USGS
Jim	Masterson	jmaster7@fau.edu	FAU Harbor Branch Oceanographic



Laura	Anthony	laura.anthony@noaa.gov	NOAA
John	Reed	jreed12@fau.edu	Harbor Branch Oceanographic Institute
Megan	McCuller	megan.mcculler@naturalsci ences.org	North Carolina Museum of Natural Sciences
Nolan	Barrett	barrettnh@g.cofc.edu	Georgia Institute of Technology
Kelley	Brumley	kbrumley@fugro.com	Fugro
Asako	Matsumoto	amatsu@gorgonian.jp	Chiba Institute of Technology
Scott	France	france@louisiana.edu	University of Louisiana at Lafayette
Michael	Vecchione	vecchiom@si.edu	NOAA National Systematics Lab
Robert	Carney	rcarne1@lsu.edu	LSU, Oceanography, emeritus
Tara	Harmer Luke	luket@stockton.edu; tara.luke@stockton.edu	Stockton University
Alexis	Weinnig	aweinnig@temple.edu	Temple University
Amy	Wagner	amy.wagner@csus.edu; amywagner98@gmail.com	California State University, Sacramento
Danielle	Power	danielle.l.power@noaa.gov	NOAA Ship Okeanos Explorer
J	Dunn	christopher.dunn@noaa.gov	NOAA OER
Kevin	Jerram	kjerram@ccom.unh.edu	UNH
Shannon	Ноу	shannon.hoy@noaa.gov	NOAA OER
Estefania	Rodriguez	erodriguez@amnh.org	American Museum of Natural History

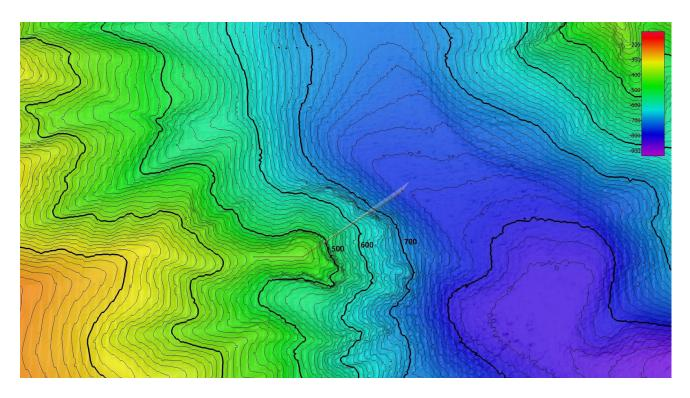
Dive Purpose	The primary objective of this dive is to explore and characterize a mid-Atlantic
	canyon wall with a relatively steep slope that has the potential to be suitable
	habitat for deep-water coral, sponges, and associated fauna.



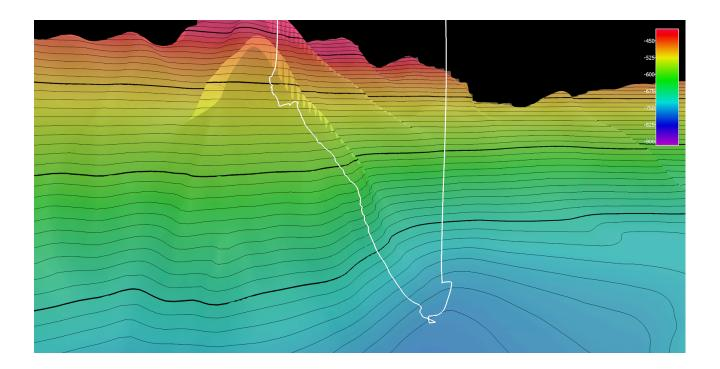
Notable	Today (7/10/19) turned out to be Paragorgia Fest 2019. We explored a north facing wall of Baltimore Canyon. We started the dive at approximately 760 meters and worked our way up to 494 meters by the end of the dive. There was a relatively dense nepheloid layer through the majority of the dive, however, it did not impede operations. At the base of the canyon wall and up to about 531 meters the seafloor was relatively sedimented with scattered rock debris and many burrow holes in the face of the wall. In this area we observed numerous <i>Chaceon</i> red crabs of various sizes, some in mating pairs, copious brittle star arms extending from the below shallow layer of sediment, Munida squat lobsters, fly trap anemones, and >10 skates on the seafloor. As we continued up the slope and we observed larger rock outcrops and overhangs that were home to a high density of <i>Paragoriga sp.</i> colonies, some of which were over two meters in size. Alongside the <i>Paragorgia sp.</i> colonies we also observed <i>Anthethela sp.</i> and <i>Primnoa</i> <i>resedaeformis</i> colonies, as well as a few different species of sea stars (<i>Poraniomorpha hispdia</i> and <i>Porania pulvillus</i>). The densely packed coral colonies were also covered with shrimp (pandalids, possibly <i>Heterocarpus sp.</i>) and we also observed skate or shark eggs attached to <i>Paragorgia.</i> We suction sampled two of the shrimps, collected a piece of Paragorgia (with two shrimp associates still attached), and two bonus shrimp swam into the biobox of their own volition (so a total of 6 shrimp samples!). A high number of skate sightings - BIG <i>Paragorgia</i> colonies
Observations Community Presence/ Absence (community is defined as more than two species)	 Corals and Sponges Chemosynthetic Community High biodiversity Community Active Seep or Vent Extinct Seep or Vent Hydrates
Feature Type	Submarine Canyon, Scarp/wall
SeaTube Link (science annotation system)	https://data.oceannetworks.ca/SeaTubeV2?resourceTypeId=1000&resourceId=23621&diveId=1 513



Overall Map of the ROV Dive Area



Close-up Map of Main Dive Site





Representative Photos of the Dive



Chaceon red crabs on the sedimented slope during the first half of the dive



First sightings of a steep wall face, enhabitated by zooanthids and an Anthothella sp.





One of the many rays/skates seen throughout the dive. Also observed numerous ray/skate/shark egg casings on he seafloor and attached to *Paragorgia* branches.



Close up of Paragorgia sp. with shrimp (pandalids, possibly *Heterocarpus sp.*), squat lobster (*Eumunida picta*), and a shark/ray/skate egg case attached.






Clusters of Paragorgia and Primnoa resedaeformis colonies on a ledge as the dive continued up slope



Wide angle camera view of dense *Paragorgia* colonies (some very large) on a rock ledge right before assent at the end of the dive

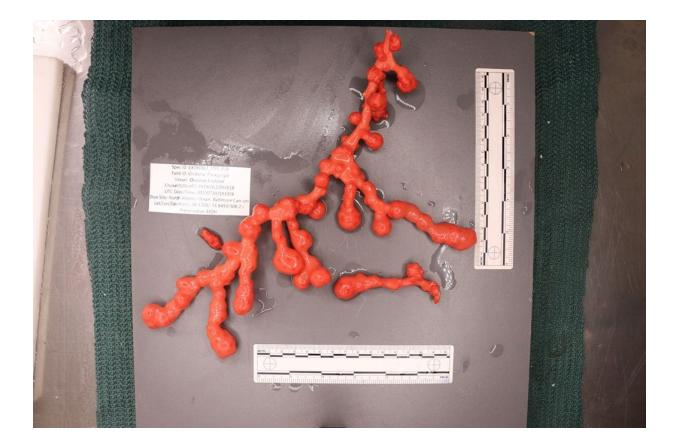


Samples Collected



Sample ID	EX1903L2_D18_01B	
Date (UTC)	20190710	
Time (UTC)	191045	
Depth (m)	516.1	
Temp. (°C)	5.907	
Field ID(s)	Shrimp, Pandalidae	
Associates		
	Associates Sample ID	Field Identification
	EX1903L2_D18_01B_A01	Shrimp, Pandalidae
	EX1903L2_D18_01B_A02	Amphipoda
Comments		






Sample ID	EX1903L2_D18_02B			
Date (UTC)	20190710			
Time (UTC)	193304	193304		
Depth (m)	508.2			
Temp. (°C)	6.432			
Field ID(s)	Paragorgia			
Associates				
	Associates Sample ID	Field Identification		
	EX1903L2_D18_02B_A01	Shrimp, Pandalidae		
	EX1903L2_D18_02B_A02	Shrimp, Pandalidae		
Comments				






Sample ID	EX1903L2_D18_03G	
Date (UTC)	20190710	
Time (UTC)	195200	
Depth (m)	507.1	
Temp. (°C)	6.596	
Field ID(s)	Rock	
Associates		
	Associates Sample ID	Field Identification
	EX1903L2_D18_03G_A01	Porifera
	EX1903L2_D18_03G_A02	Hydrozoa
	EX1903L2_D18_03G_A03	Tubeworm (Annelida)
	EX1903L2_D18_03G_A04	Porifera
Comments		





Sample ID	EX1903L2_D18_04B	
Date (UTC)	20190710	
Time (UTC)	could not be ascertained as this was an unintentional sample	
Depth (m)	NA	
Temp. (°C)	NA	
Field ID(s)	Shrimp, Pandalidae	
Associates		
	Associates Sample ID	Field Identification
	No associates	
Comments	Unintentional Sample	





Sample ID	EX1903L2_D18_05B		
Date (UTC)	20190710	20190710	
Time (UTC)	could not be ascertained as this was an unintentional sample		
Depth (m)	NA	NA	
Temp. (°C)	NA		
Field ID(s)	Shrimp, Pandalidae		
Associates			
	Associates Sample ID	Field Identification	
	No associates		
Comments	Unintentional Sample		

Please direct inquiries to:

NOAA Office of Ocean Exploration & Research 1315 East-West Highway (SSMC3 10th Floor) Silver Spring, MD 20910 (301) 734-1014

