

Okeanos Explorer ROV Dive Summary

Dive Information

General Location	83°W	82°W	81°W	80°W	79°W	78°W	77°W	76°W	75°W
Мар	NJ.EE			S.	J			Ocean E and Res	xploration earch
	a2"N					-	Dive 10		Here
	al "N								1 Park
	N, oe	4							- Here
	N° ⁴		Po	rt Canaveral					- Proce
	28°N								- Loc
	N _{2,2} 0 20 40 83°W	Nautical M 80 82°W	Niles 81°W	80°W	79°W		77°W	76°W	75'W
General Area	U.S. South								
Descriptor	Dieberdee	"Inlinging	,,						
Site Name	Richardsor								
Science Team Leads	Amy Wagr	er (CSUS)	and Alexi	is Weinnig	(Temple)				
Expedition Coordinator	Kasey Can		A-OER)						
ROV Dive Supervisor	Chris Ritte	r (GFOE)							
Mapping Lead	Shannon H	loy (NOAA	-OER)						

ROV Dive Name

Cruise	EX1903L2
Dive Number	Dive 10

Equipment Deployed

ROV	Deep Discoverer				
Camera Platform	Seirios				
	✓CTD	✓ Depth	✓ Altitude		
ROV	✓ Scanning Sonar	✓ USBL Position	✓ Heading		
Measurements	✓ Pitch	✔ Roll	✔ HD Camera 1		
	✔HD Camera 2	✓ Low Res Cam 1	✓ Low Res Cam 2		
	✓ Low Res Cam 3	✓ Low Res Cam 4	✓ Low Res Cam 5		
Equipment Malfunctions					
ROV Dive Summary Data (from	Dive Summary: EX1	903L2_DIVE10			
Processed ROV)	^^^^^		~~~~~		
	In Water:	2019-07-01T12:27:12.80584	48		
	32°	, 5.738' N ; 77°, 40.082' W			
	On Bottom:	2019-07-01T13:04:56.5537	33		
	32°, 5.785' N ; 77°, 39.877' W				
	Off Bottom:	2019-07-01T20:07:05.2757	98		
	32°, 5.346' N ; 77°, 40.22' W				
	Out Water:	2019-07-01T20:34:45.82112	20		
	32°, 5.543' N ; 77°, 40.062' W				
	Dive duration:	8:7:33			
	Bottom Time:	7:2:8			
	Max. depth:	886.0 m			
Special Notes					



First Name	Last Name	Affiliation	Email
Peter	Auster	peter.auster@uconn.edu	UConn & Mystic Aquarium
Cristina	Cedeño-Posso	cristina.cedeno@invemar.org.co; cristina.cedeno@hotmail.com	Invemar, Colombia
Mike	Ford	michael.ford@noaa.gov	NOAA
Kenneth	Sulak	jumpingsturgeon@yahoo.com	U.S. Geological Survey (Emeritus)
Christopher	Mah	brisinga@gmail.com	Dept. of Invertebrate Zoology, NMNH Smithsonian
Kelley	Brumley	kbrumley@fugro.com	Fugro
Kevin	Kocot	kmkocot@ua.edu	University of Alabama
Scott	France	france@louisiana.edu	University of Louisiana at Lafayette
Michael	Vecchione	vecchiom@si.edu	NOAA National Systematics Lab
Robert	Carney	rcarne1@lsu.edu	LSU, Oceanography, emeritus
Tara	Harmer Luke	luket@stockton.edu; tara.luke@stockton.edu	Stockton University
Alexis	Weinnig	aweinnig@temple.edu	Temple University
Amy	Wagner	amy.wagner@csus.edu; amywagner98@gmail.com	California State University, Sacramento
Danielle	Power	danielle.l.power@noaa.gov	NOAA Ship Okeanos Explorer
J	Dunn	christopher.dunn@noaa.gov	NOAA OER
Kevin	Jerram	kjerram@ccom.unh.edu	UNH
Shannon	Ноу	shannon.hoy@noaa.gov	NOAA OER

Scientists Involved (provide name, affiliation, email)

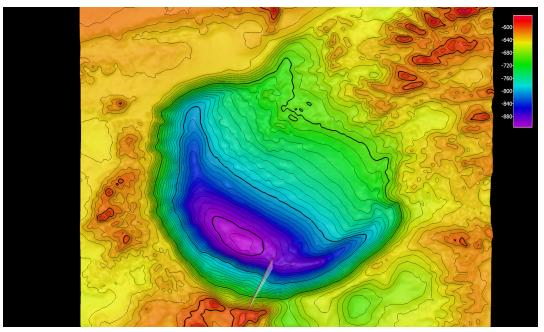
Dive Purpose This site is to the south of the region explored on the Windows to the Deep 2018 expedition when a large deep sea reef was discovered. Leg 1 of the Windows to the Deep 2019 mapped more of the area and found this feature that appears to be an underwater slump and has the same characteristic mounds around the top of the feature as those seen in Richardson Reef. This dive will help to identify any further extent of the reef complex.



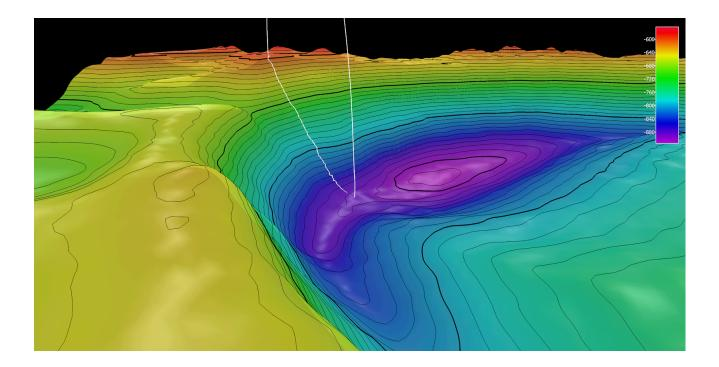
Dive Description	The ROV launched at 12:17 UTC and reached bottom, slightly to the south of the first waypoint, at 13:04 UTC and a depth of 885 m. The bottom was primarily fine-coarse sediment and coral rubble with very little coral or sponge coverage. There was a high amount of detritus in the water column and visibility was relatively low compared to previous dive sites. The dive proceeded up the feature at a constant pace due to the long dive track, observing many fish including cusk eels and Atlantic roughy, and fan-shaped bryozoans (Phidoloporidae family). Several swimming polychaetes (<i>Tomopteris sp.</i>) were seen swimming near the bottom and in the Seirios camera. As the bottom became more rocky, there were more bamboo (<i>Isididae sp.</i>) and primnoid corals present. Towards the top of the feature, there were large outcrops of exposed manganese encrusted rocks with large <i>Lophelia pertusa</i> colonies on the edges. At the top of the feature as the slope flattened out, there was a smaller abundance of stony corals and a softer, sediment bottom with smaller octocorals and sponges. During the dive, we collected five biological samples. The ROV began the ascent to the surface from a depth of 591 meters at 20:07 UTC.
Notable Observations	
Community Presence/ Absence (community is defined as more than two species)	 Corals and Sponges Chemosynthetic Community High biodiversity Community Active Seep or Vent Extinct Seep or Vent Hydrates
Feature Type (CMECS)	Colonized Deepwater/Coldwater Reef; Rock Outcrop, Hole/Pit, Ridge
SeaTube Link (science annotation system)	https://data.oceannetworks.ca/SeaTubeV2?resourceTypeId=1000&resourceId=23621&diveId=1 433



Overall Map of the ROV Dive Area



Close-up Map of Main Dive Site





Representative Photos of the Dive




Three sea toads, or coffinfish, (family Chaunacidae) were seen throughout the dive.



Several large bamboo coral (Isididae sp.) were seen on rock outcroppings.





Large *Lophelia pertusa* colonies were seen near the top of the feature at a depth around 600 m on the edges of exposed rock slabs.

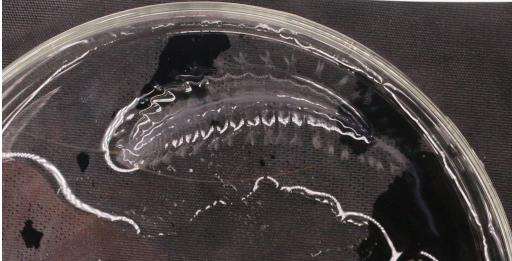


Octopus seen towards the end of the dive at the top of the feature.



Samples Collected

Spec ID: EX1903L2_D10_01B Field ID: Annelida, Tomopteridae (swimmin) Polychaete) Vessel: Okeanos Explorer CruiseID/DiveID: EX1903L2/DIVE10 UTC Date/Time: 20190701/152033 Dive Site: North Atlantic Ocean, Richardson Jell, fish Lat/Lon/Depth(m): 32.0936/-77.6668/789.94 Preservative: Formalin




Sample ID	EX1903L2_D10_01B			
Date (UTC)	20190701			
Time (UTC)	152033			
Depth (m)	789.9			
Temp. (°C)	8.115			
Field ID(s)	Tomopteridae (swimming Polychaete)			
Associates				
	Associates Sample ID	Field Identification		
	No associates			
Comments				






Sample ID	EX1903L2_D10_02B			
Date (UTC)	20190701			
Time (UTC)	163532			
Depth (m)	756.3			
Temp. (°C)	8.181			
Field ID(s)	Bryozoan			
Associates				
	Associates Sample ID	Field Identification		
	EX1903L2_D10_02B_A01	Ophiuroids		
	EX1903L2_D10_02B_A02	Microfossils		
	EX1903L2_D10_02B_A03	Unknown		
Comments				





Sample ID	EX1903L2_D10_03B	
Date (UTC)	20190701	
Time (UTC)	174520	
Depth (m)	716.3	
Temp. (°C)	8.317	
Field ID(s)	Isididae	
Associates		
	Associates Sample ID	Field Identification
	No associates	
Comments		





Sample ID	EX1903L2_D10_04B		
Date (UTC)	184701		
Time (UTC)	174520		
Depth (m)	638.8		
Temp. (°C)	8.823		
Field ID(s)	Plexaurid (possibly Swiftia sp.)		
Associates			
	Associates Sample ID	Field Identification	
	EX1903L2_D10_04B_A01	Amphipoda	
Comments			





Sample ID	EX1903L2_D10_05B			
Date (UTC)	20190701			
Time (UTC)	200218			
Depth (m)	593.0			
Temp. (°C)	9.188			
Field ID(s)	Gilbertaster sp.			
Associates				
	Associates Sample ID	Field Identification	Count	
	EX1903L2_D10_05B_A01	Primnoidae		
	EX1903L2_D10_05B_A02	Hydrozoa		
Comments				

Please direct inquiries to:

NOAA Office of Ocean Exploration & Research 1315 East-West Highway (SSMC3 10th Floor) Silver Spring, MD 20910 (301) 734-1014

