

NOAA SHIP OKEANOS EXPLORER R-337

"America's Ship for Ocean Exploration"

EX0909 Mapping Field Trials

Leg 3

Hawaiian Islands

Oct 1, 2009 to Oct 21, 2009 Honolulu, HI to Honolulu, HI

CRUISE REPORT

By

Mashkoor Malik, Nicola Verplanck, Elaine Stuart, Lillian Stuart, Kelly Elliot, Melissa Johnson, Megan Nadeau and Adam Lemire



Table of Contents

1. Purpose	3
2. Participating personnel	3
3. Mapping sonar setup	3
4. Data acquisition summary	4
5. Data processing	7
6. Results	7
6.1. Mapping Areas	
HMRG multibeam sonar synthesis holiday mapping	7
Wini and adjacent seamounts	9
Kealakekua Bay mapping area	10
PMNM priority area mapping	11
6.2. System analysis	12
Evaluation of best course for optimal EM 302 data collection	12
Evaluation of multibeam bathymetric data variability during DP test	13
6.3. Wreck investigation	14
USS SS-28 and USS Queenfish	14
USS Bluegill	16
7. Table of Cruise Statistics	17
8. Cruise Calendar	18
9. Daily cruise log	19
10. Tables of data files collected	24
XBT / CTD Files Collected during the cruise	24
Multibeam files collected during the cruise	26
11. Acknowledgements	32
12. References	33
Appendix A: EM 302 PU Parameters	35
Appendix B: Map sheets	43

1. Purpose

The purpose of this cruise report is to briefly describe the data acquisition and processing with out going into the detailed setup of the multibeam and ancillary sensors. For details about setup of the various equipment / sensors please refer to 'NOAA Ship Okeanos Explorer Readiness Report' which can be obtained from the ship [1].

This report provides details about mapping operations of EX0909 Leg 3 field trial cruise conducted from Oct 1-21, 2009. The objectives of the cruise have been outlined in the cruise instructions [2] which included primary objectives to test, troubleshoot, refine and evaluate EX mapping systems, sensors, protocols and procedures to support systematic exploration and secondary objective to map the areas in vicinity of Hawaiian Island which are of national and regional interest.

2. Participating personnel

CDR Joe Pica	Ship's Master	OMAO
LT Nicola Verplanck	Field Operations Officer	OMAO
Mashkoor Malik	Expedition coordinator	OER
Elaine Stuart	Senior Survey Technician	OMAO
Lillian Stuart	Survey Technician	OMAO
LT Megan Nadeau	Mapping watch stander	OER
Kelly Elliot	Mapping watch stander	OER
Melissa Johnson	Mapping watch stander	OER Intern
Adam Lemire	Mapping watch stander	OER Intern
Webb Pinner	Telepresence lead	OER

3. Mapping sonar setup

NOAA Okeanos Explorer (EX) is equipped with a 30 kHz Kongsberg EM 302 multibeam sonar and a 3.5 kHz Knudsen sub-bottom profiler (SBP 3260). During this cruise EM 302 bottom bathymetric and backscatter data were collected. Additionally water column data logging for EM 302 was turned on where interesting features were observed in the water column, however no notable water column targets were picked up during this cruise.

The ship used a POS MV ver. 4 to record and correct the multibeam data for any motion. C-NAV GPS system provided DGPS correctors with position accuracy expected to be better than 2.0m.

All the corrections (motion, sound speed profile, sound speed at sonar head, draft, sensor offsets) are applied during real time data acquisition in SIS ver. 1.04. XBT casts (Deep Blue, max depth 760 m) were taken every 6 hours (0000, 0600, 1200 and 1800 local time). XBT cast data were converted to SIS compliant format using NOAA Velociwin

ver. 8.92 Plus. Also when the time allowed, the CTD casts up to 800 m were conducted to provide training to the deck, bridge and survey departments in lieu of 1200 XBT cast. Complete list of XBT and CTD casts conducted is provided in Section 10.

During July 2009 the ship reported one of the transmit boards defective (TX 36 # 16). The board was replaced on 4 Sept, 2009 by a spare board sent in by Kongsberg, Inc. However, the same board (TX 36 # 16) failed a BIST on 3 October, 2009. The EM 302, in spite of one defective transmit board provided good quality data during the initial tests soon after departing Honolulu, HI. Based on these initial tests it was decided that ship will continue its mapping mission. The affects of the defective transmit board on the data quality was assessed through out the cruise by comparing this cruise data with earlier cruises. In presence of heavy seas, the data showed residual motion artifacts but it could not be determined conclusively if these artifacts are due to the defective transmit board. The ship expects to receive the replacement board once back in Honolulu, HI and further tests are being planned to ensure that these data quality issues are addressed after replacement of the defective TX board.

4. Data acquisition summary

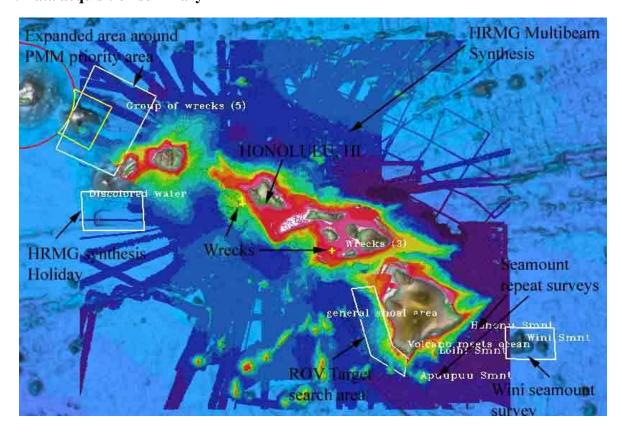


Figure 1: Over view of planned mapping areas during EX0909_Leg 3 cruise (shown as white boxes).

The ship departed Honolulu, HI on 1 October, 2009. The data were collected during transit from Honolulu, HI to working grounds (Oct 1 - 3) in vicinity of Wini Seamount. During the transit the ship collected data over the Hawaii Mapping Research Group (HMRG) identified holidays. The ship worked around Wini Seamount from Oct 3 - 6 mapping the extent of Wini seamount. The weather in this area provided some serious challenges to the data quality. The lines were being run ~ 30 degrees off the swell and still a lot of bubble sweep down episodes were degrading the bathymetric and backscatter data quality severely. It was decided to devote some time to determine the best possible course for the multibeam operations. On 4 Oct, a star line pattern was run over Wini seamount which enabled the ship to collect the multibeam data in several different directions with respect to swell. The details of the results are provided in following sections. Four distinct peaks were mapped around Wini Seamount. No craters were observed on the Wini seamount. The ship then transited to the west of Big Island. During the transit several seamounts including Apuupu, Loihi and Hononu seamounts were mapped. The ship reached west of Big Island mapping area on 7 Oct and started collecting data in support of future ROV dives. The ship conducted mapping operations in this area till 10 Oct. On 11 Oct the ship started 72 hrs long dynamic positioning (DP) test to test the endurance of DP system and its ability to hold station and conduct maneuvers necessary in support of ROV operations. A separate report is being generated for these tests [7]. While holding station ~ 1 hrs of multibeam sonar data were collected to help identify the variability of multibeam bathymetric and backscatter data on 11 October. However, due to several factors including large seafloor slope and variations in ship's heading the preliminary processing of these data indicate that this experiment will need to be repeated again with more favorable conditions (most importantly - relatively flat seafloor)

The ship concluded DP test on 14 Oct \sim 1200 and anchored off Kona waiting for the steering pump spare part. The ship stayed at anchor from 14 Oct 1500 – 15 Oct 1530 off Kona, HI. During this time the spare part for the steering pump was picked up and also the crew enjoyed few hours of liberty in Kona, HI. The ship commenced her transit to the Papahanaumokuakea Marine National Monument (PMNM) working grounds. During the transit a wreck site was investigated to detect wreck of USS Blue Gill (SS- 242). In spite of detecting several features both in backscatter and bathymetric data, with comparable sizes to the reported size of the wreck, the multibeam data was not able to conclusively detect the wreck. More work with ROV is recommended to determine the location of this wreck. The ship arrived in the working areas around PMNM on 16 Oct \sim 2300.

As a result of addition of DP evolution (~ 4 days) in the cruise schedule, planned mapping of HMRG holidays off Kauai Is was cancelled and also PMNM expanded mapping area was reduced to cover only PMNM priority area. The shallow regions in this area showed a depth between 65-600 m and therefore due to time constrains not all the holidays were covered in the shallow area. EM 302 suffered a malfunction where it stopped forming received beams on 19 Oct for ~ 4 hours. Several restarts of SIS computer and TRU did not bring back the multibeam system. The problem was resolved as the system was put in simulator mode and angular coverage settings were changed. Kongsberg is being contacted to record this problem. The ship wrapped up mapping

operations in PMNM area on 20 Oct 0730 and commenced transit towards Honolulu, HI. The ship arrived Honolulu, HI on 21 Oct, 2009 at \sim 1000.

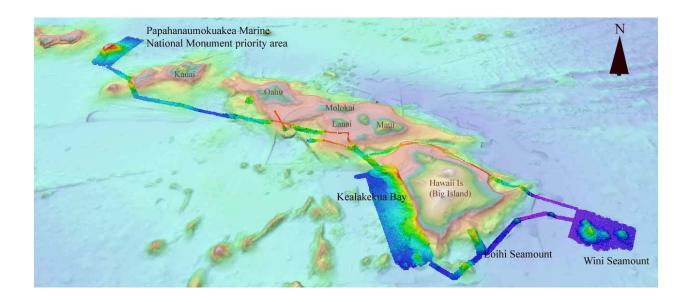


Figure 2: Over view of the EX0909 Leg mapping areas overlaid with bathymetry from ETOPO 1 [8].

5. Data processing

Angular offsets used during this cruise in the multibeam system are tabulated as below. For complete processing unit setup (PU Setup) utilized for the cruise, please refer to Appendix A.

	Roll	Pitch	Heading
Tx Transducer	0.0	0.0	359.98
Rx Transducer	0.0	0.0	0.03
Attitude	0	-0.7	0.0

Table 1: Angular offsets for Transmit (TX) and Receive (RX) transducer.

Onboard processing of bathymetric data was done in CARIS HIPS ver. 6.1 during which the data were cleaned in 'Swath Editor' and 'Subset Editor'. No tidal corrections were applied during post processing, however, no appreciable differences were observed between different lines by not applying tidal corrections.

Onboard processing of bottom backscatter data were conducted using UNH research tool 'Geocoder'. The results obtained during fair weather are encouraging but during the days when the weather was choppy, a lot of bubble sweep down episodes degraded bottom backscatter data quality severely. At the time of filing of this report, we are not sure whether the weather effects can be taken care of during post processing. Also the ship is expected to contact Kongsberg, Inc regarding these backscatter artifacts. Please note that only limited processing of backscatter data was completed during the cruise.

6. Results

This section describes briefly the results of the data collected during this cruise. This section has been divided into three main sub-sections: (1) Mapping areas (2) System analysis and (3) Wreck investigation.

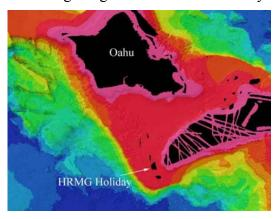
6.1. Mapping Areas

HMRG multibeam sonar synthesis holiday mapping

University of Hawaii, Hawaii Mapping Research Group (HMRG) has compiled a synthesis of multibeam sonar data around Hawaiian Islands [5], however, there are few areas around the Islands where there are only minimal multibeam data available. During transit from Honolulu, HI to Wini seamount the transit line was planned to pass over several of the HMRG holidays passing north of the Hawaii Island (Big Island). Major data holidays in HMRG multibeam synthesis that were targeted during this cruise are tabulated below:

Longitude (W)	Latitude (N)	Depth (m)
157.811	20.871	-529.55
157.044	20.418	-676.20
156.393	20.251	-3013.54
155.670	20.396	-1251.46
155.073	19 951	-339 75

Following images show the data holiday areas that were filled by EM 302 data.



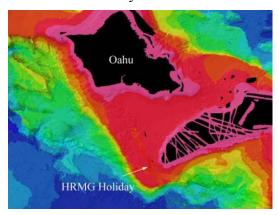


Figure 3: (Left) HRMG holiday (Right) EM 302 track line over the HRMG holidays in vicinity of Oahu.

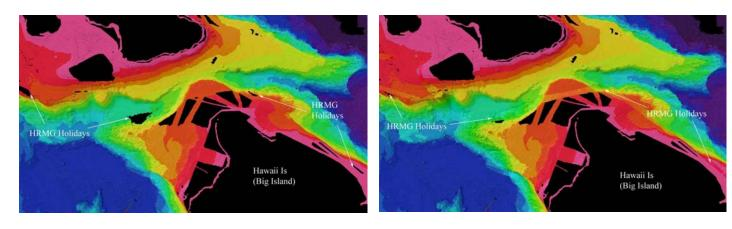


Figure 4: (Left) Image showing HRMG holidays in vicinity of Big Island (Right) EM 302 track lines over the HRMG holidays in vicinity of Big Island.

Wini and adjacent seamounts

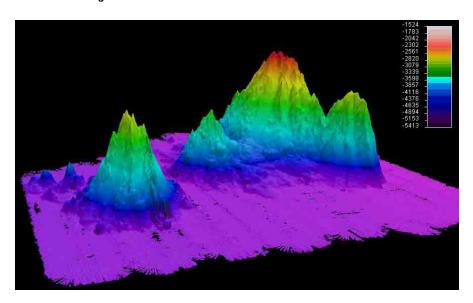


Figure 5: Image showing Wini seamount with view in direction of South West after preliminary processing of raw data. The image shows the three pinnacles in the background that form the Wini seamount. The seamount in the foreground is Alexander Seamount.

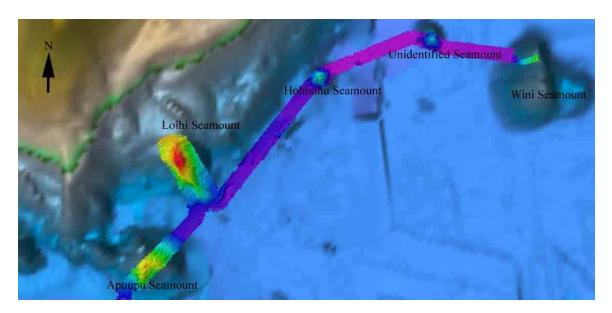


Figure 6: Seamounts that were mapped partially while in transit from Wini Seamount to the mapping area west of Big Island. The seamounts which were mapped included unidentified (but known), Hohnonu, Loihi and Apuupu Seamount.

During the transit from Wini Seamount to west of Big Island few lines were run over Loihi seamount. The data appears to show detailed structure over Loihi seamount

including 3 distinct calderas on top of the Loihi seamount. No water column targets were picked up on top of the Loihi seamount.




Figure 7: Bathymetric results over Loihi seamount.

Kealakekua Bay mapping area

This area has been well mapped and documented in the literature [e.g. 4] and provides a good opportunity to test the EM 302 performance against existing data sets. Also for 2010 planned engineering dives for ROV from the ship this area provides a good test bed which is also in relatively protected waters.

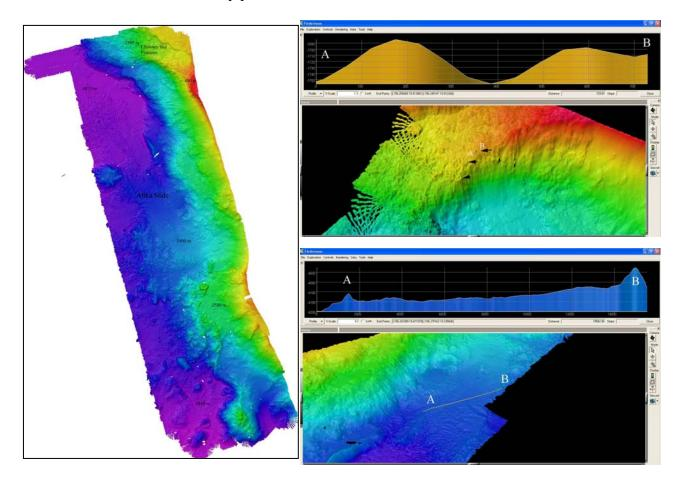


Figure 8: Left: Over view of the area mapped in the area west of Big Island. Right top: Chimney like features observed in the northern section of mapping area, provided with a depth profile across one of these features showing a crater with depth of 60 m with a diameter of ~ 200 m. Right bottom: Debris flow from the shallow part to the deeper regions forms a well defined region of ~ 9 km width which is very smooth with its boundary clearly marked (Alika slide [4]).

PMNM priority area mapping

Papahanaumokuakea Marine National Monument (PMNM) area was mapped from Oct $18 - \text{Oct } 20\ 2009$. The preliminary processing of the data show a shallow feature of ~ 65 m with several slides visible around the feature. The depths fall off to ~ 4500 on the side of the feature.

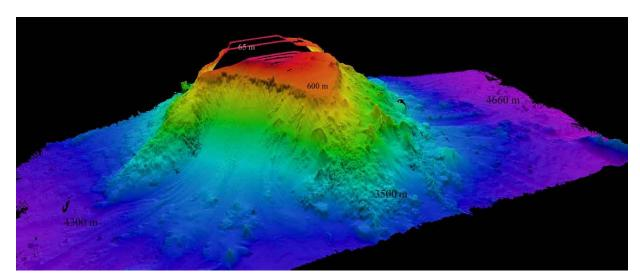


Figure 9: Preliminary results of the EM 302 bathymetric data over the PMNM priority area.

6.2. System analysis

Evaluation of best course for optimal EM 302 data collection

It has been realized that EM 302 multibeam sonar seems to perform better when the ship is not heading into the swell / sea right ahead. This experiment was meant to provide data to quantitatively analyze the effect of ship heading with respect to the sea waves and swells.

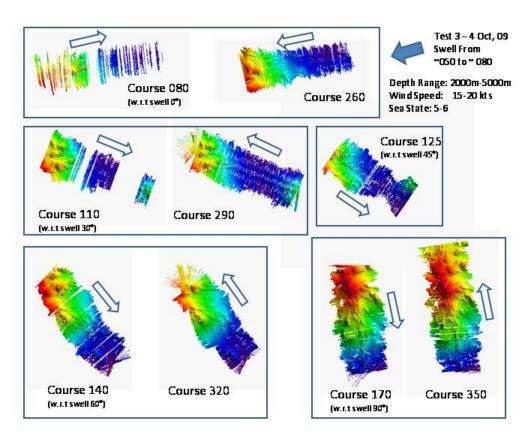
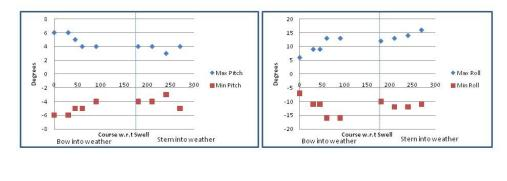


Figure 10: Image showing mapping results with lines run over Wini seamount in different directions

Track lines over ~ 10 miles were collected while running the ship in directions of 000, 180, 030, 210, 060, 240, 090 and 270 with respect to the swell. The results indicate that the best direction to run the survey lines is beyond 30 degrees from the swell. However, for the perpendicular to the swell lines, although the data quality was observed to be the best but the ship rolled violently.

Apart from serious design modifications, the ship is expected to continue to have the bubble sweep down issues. It is suggested that weather conditions should be considered while laying out the mapping plan to avoid track directions less than 30 degrees with

respect to swell directions to avoid severe bubble sweep down related degradation of data.



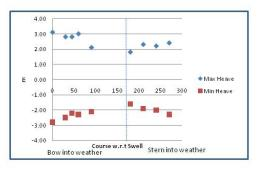


Figure 11: Results of heave, roll and pitch observed while running mapping lines in different directions with respect to swell.

Evaluation of multibeam bathymetric data variability during DP test

Dynamic Positioning (DP) system onboard enables the ship to hold station within few meters with the help of a bow thruster and 2 stern thrusters. Three sets of 100 pings were collected over a period of ~ 1 hour. In ideal conditions (calm conditions, no heading and position variations), the same beam is expected to be sampled over 100 pings and therefore enables a computation to infer uncertainty due to the sonar system itself. Field evaluations of multibeam sonar bathymetric data variability by holding station using DP system has been attempted by de Moustier [6]. A strict requirement described by [6] is to have a relatively flat seafloor so as to enable ping to ping comparison in presence of small variations in ship's heading. EM 302 system compensates for ship's motion (pitch and roll stabilization) therefore the same beam may not be falling over the same part of the seafloor in presence of ship motion. If the seafloor is relatively flat these variations will have minimal impact but during this experiment the seafloor depth varied (across track) by more than 1000 m. It is expected that further processing of these results will be carried on shore and it is recommended that this experiment be repeated to assess

uncertainty of the EM 302 bathymetric data which is an essential component of over sonar uncertainty.

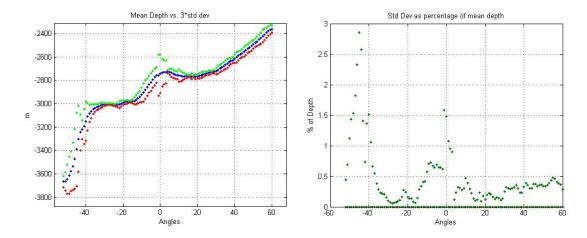


Figure 12: (Left) Mean depth plotted against transmit angle (Blue). Red and green points show the 3 x Std deviations of bathymetric data. (Right) Standard deviation plotted as percentage of mean depth plotted against transmit angle. Please note that the plot on the right is not symmetrical. Also the percentage of std deviation seems to be exceptionally large beyond 40 degrees transmit angle.

6.3. Wreck investigation

Three wrecks' location was provided by Kayleen Keller (http://papahanaumokuakea.gov/). The locations of these wrecks are listed below:

Ship Name	Latitude	Longitude	Depth (m)	Dimensions*
SS 133 – S-28	21.3333	-158.333	2300	66.8 (L), 6.3 (B), 4.9 (D)
SSk 242 Bluegill	20.59166	-156.90829	500	95 (L), 8.3 (B), 5.2 (D)
SS 393 Queenfish	21.43167	-158.345	2600	94.9 (L), 8.3 (B), 5.1 (D)

^{*} L – Length; B – Beam, D- Draft. Source: wikipedia.org

All of these wrecks are of WW II submarines.

USS SS-28 and USS Queenfish

USS SS-28 and USS Queenfish wrecks were investigated during EX0909-Leg 2 (Sept 2009). The wreck sites were mapped for several hours running several lines over the wreck sites, however, no features mimicking wrecks were observed in the bathymetric and backscatter data. Images showing the bathymetric data collected over these expected wreck sites are provided below:

NOTE: These two wrecks were explored during EX0909-Leg 2. For complete list of multibeam lines that were collected over these features please consult the cruise report for EX0909-Leg 2 cruise [3].

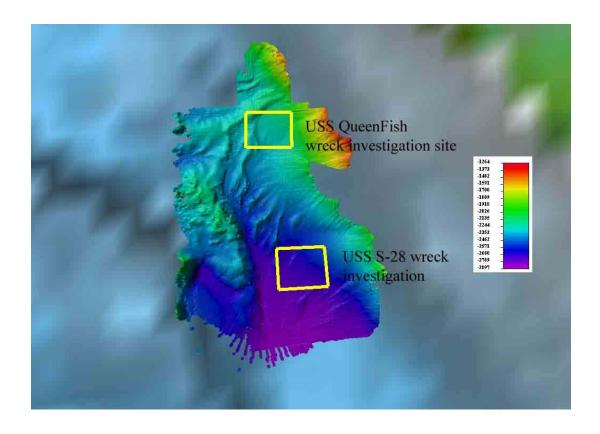


Figure 13: Overview of the EM 302 data collected in vicinity of wreck sites of SS-133 and USS Queenfish.




Figure 14: An oblique view of bathymetric data collected over reported wreck site of USS Queenfish. The area is marked with a square with 3000 m dimensions.




Figure 15: An oblique view looking north over the expected wreck site of USS S-28. No wreck like features were observed in the EM 302 bathymetric and backscatter data.

USS Bluegill

The ship investigated USS Bluegill wreck site location during night of 15/16 October, 2009. A total of 4 passes were made in an area ~ 2-3 km around the reported position of the wreck. Several features, with comparable sizes to the wreck, were discernable in both bathymetric and backscatter data. Due to a large number of geological features, around the reported position of the wreck, on the seafloor it was not possible to conclusively determine the location of the wreck by the EM 302 data alone. Future work using ROV is recommended to investigate the targets detected by EM 302. Following images show the results of EM 302 data around the wreck location.



Figure 16: Over view of the USS Bluegill wreck investigation site.

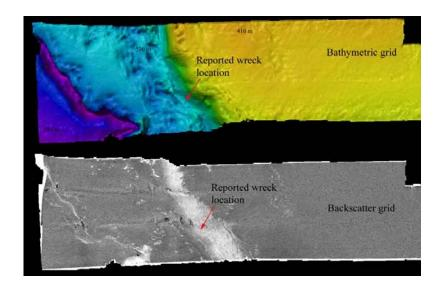


Figure 17: Bathymetric and backscatter grid around the USS Bluegill wreck site.

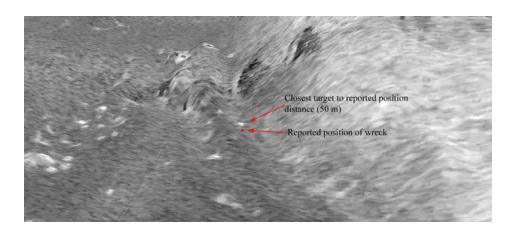


Figure 18: Zoomed in view around the reported wreck position of USS Bluegill. Several bathymetric and backscatter targets were identified close to the reported wreck position with closest backscatter target ~ 50 m from the reported wreck position.

7. Table of Cruise Statistics

Dates	10/1/09 - 10/21/2009
Weather delays	0
Total non-mapping days	5
Total survey mapping days	15
Total transit mapping days	2
Line kilometers of survey	5855
Beginning draft	13'11"(fwd)14'3.5" (aft)
Average ship speed for survey	8.7 Kts

8. Cruise Calendar

			October 2009			
Mon	Tue	Wed	Thu	Fri	Sat	Sun
			Ship departed Honolulu, HI ~ 1500. Intern training, Heavy weather	Ship in transit to Wini Seamount. Going north or Big Island trying to cover HMRG holidays	Arrived Wini Seamount. Conducted star lines to assess best course w.r.t to swell	Continue running main-scheme lines over Wini seamount
Continue running main-scheme lines over Wini Seamount. CTD cast at 1215 to 800 m	6 Finished Main scheme lines. Transiting towards other seamounts. CTD cast at 1215 to 800 m	7 Arrived west of Big Island mapping site. Conducted CTD cast to 800 m at 1215	8 Continue running main scheme lines in area west of Big Island. CTD cast to 800 conducted Small boat ops	9 Keleakekua Bay survey. CTD cast to 800 m. Small boat ops.	10 Kealeakekua Bay survey. CTD cast to 800 m. Small boat ops.	72 hrs DP test in progress, started 1200. Multibeam remains secured
12 72 hrs DP test in progress	13 72 hrs DP test in progress	14 Concluded 72 hrs DP test ~ 1200. Anchor Kealakekua Bay	Lifted anchor 1530. Commenced transit towards the wreck site	Investigation of USS Bluegill wreck. Continue transit towards the wreck site	17 Commenced working in PMNM area	Continue mapping ops in PMNM area CTD cast to 800 m
Continue mapping ops in PMNM area CTD cast to 800 m. EM302 malfunction for ~ 4 hrs	20 Commenced transit towards Honolulu, HI	21 Arrived Honolulu, HI				

9. Daily cruise log

(ALL TIMES LOCAL HDT)

1 October 2009

Departed from Honolulu, HI \sim 1500. Got into heavy weather with lot of pitching and heaving during the night. The multibeam was not performing well due to a lot of bubble sweep down problems.

2 October 2009.

Continue transit towards Wini seamount covering HMRG holidays west and north of the Big Island. Weather conditions are sea-state 5-6 with 6-8 feet of swell. Multibeam performance remains degraded due to heavy weather.

3 October 2009

Arrived Wini seamount working grounds \sim 0700. Started the main scheme lines. Sea-state is 4-5 with wind 15-20 kts. Swell direction: From \sim 050 \sim 080.

Plan to run a star pattern to find out the best course in heavy weather. It has been realized that multibeam seem to perform better when the ship is not heading into the swell / sea right ahead. This experiment is meant to provide data to quantitatively analyze the effect of ship heading with respect to the sea waves and swells.

The ship stopped to fix the CNAV comport connection. Ets physically removed the comport and tightened the connection. During this stop the multibeam was stopped also and a BIST test showed that transmit board # 16 is bad. The board was then swapped with board # 18 and another BIST showed that board # 18 is now bad – confirming that it is the board and not the slot. Upon verification from OPSO it was learnt that the same board (Board # 16) failed in August and was replaced by a spare sent in from Kongsberg. The boards were then placed in their respective places (non-functioning board is now at slot # 16 again).

4 October 2009

Continue to run the main scheme lines. Finished acquisition of star lines 04 Oct 0100. Collected lines in directions of 000, 180, 030, 210, 060, 240, 090 and 270 with respect to the swell. The results indicate that the best direction to run the survey lines is beyond 30 degrees from the swell. However, for the perpendicular to the swell lines, although the data quality was observed to be best but the ship rolled violently.

5 October 2009

Continue running lines over Wini seamount. CTD cast conducted 1215-1300 to train survey, deck and bridge to a depth of 800 m.

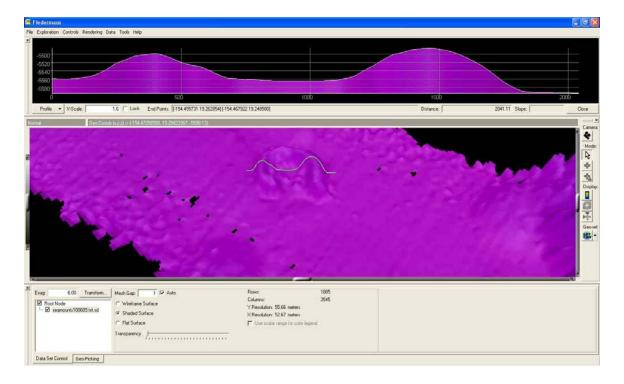
6 October, 2009

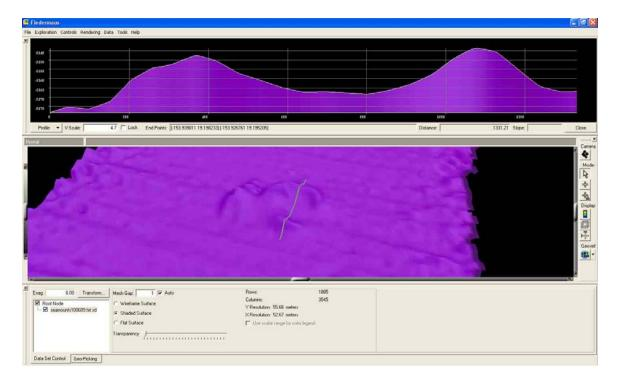
Finished running main scheme lines over Wini Seamount in the morning. Transiting towards other Seamounts.

1210-1325 - Conducted CTD cast

The ship transited to the west of Big Island mapping area over night going over the seamounts which were identified in the existing satellite derived and HMRG data sets.

The ship also transited over features which appear to have a shape of horse shoe. These features rise ~ 45 - 60 m above the seafloor and have a diameter of ~ 800 - 1100 m.





The information about these features was sent to Dr. Hammond which initiated following reply:

"* "Stephen R. Hammond" <Stephen.R.Hammond@noaa.gov> [Fri 09 Oct 2009 01:23:55 AM EDT]:

> Craig (and Mashkoor),

>

The first feature, and possibly the second, look like small, sedimented volcanic cones of the type I discussed in that paper I sent to you a while back. The breached crater/caldera morphology is very common along the Juan de Fuca Ridge as well as elsewhere along the East Pacific Rise. I suspect these are quite old features that are roughly the age of the crust on which they lie, i.e., that they formed on, or in close proximity, to a spreading center. ----Steve"

7 October

The ship started running main scheme line in the area west of Big Island. A CTD cast was conducted to 800 m of water depth at 1215.

8 October

The ship continued running main scheme lines in the Kealakekua Bay area west of Big Island. CTD cast up to 800 m water depth conducted at 1215.

9 October

The ship continues to run the lines over Kealakekua Bay area. Lavolvo was contacted today to provide input for the mapping areas to find suitable targets for ROV engineering dives. Some of the interesting features that were found in this area are:

10 October

Small boat operations were conducted to run the small boat to break in the engine. CTD cast was conducted to 800 m water depth. Continue mapping ops in Kealeakekua Bay.

11 October, 2009

72 hrs DP test continues. \sim 45 minutes of data while the ship held station (in water depths of 2400 – 3600 m) were collected to assess the variability of bathymetric and backscatter data. The preliminary results however indicate that further processing will be required to determine the usability of these data sets for assessing the variability of multibeam bathymetric data.

12-14 Oct - 72 hrs DP test concluded on $14 \text{ Oct} \sim 1500$. The ship then transited towards Kona to anchor from 14 Oct 1500 - 15 Oct 1500.

15 October – The ship commenced transit towards the USS Bluegill wreck \sim 1530 and reached the reported location \sim 2300. The ship then ran 3 track lines around the wreck. But the multibeam sonar was not able to positively identify the location of the wreck. More details about the data processing are provided in the data acquisition and processing section.

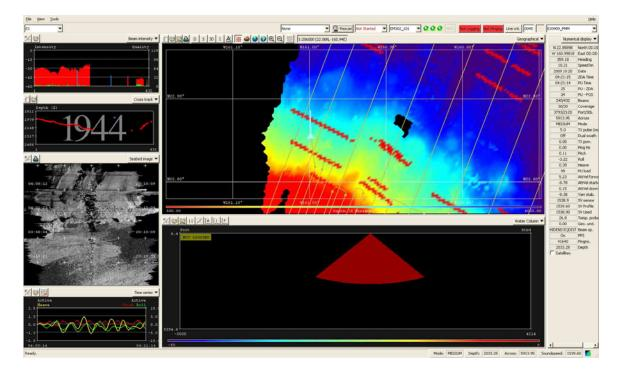
16 Oct Continue transit towards PMNM mapping area west of Kauai.

17 Oct – Arrived PMNM working grounds ~ 0130 . Commenced mapping in the area.

18 Oct – Secured TSG pump due to large swells. Multibeam performance also degraded. Continue working in PMNM priority area. The area gets very shallow near the boundary of PMNM and swath coverage decreases to \sim few hundred meters. Therefore the top of the shallow feature was not covered to full extent leaving considerable holidays. Several small lines were run over the feature but it is inevitable that there will be holidays on top of the feature. The reported least depth (on the NOAA chart) is 19 fathoms (\sim 40 m). The least depth observed during the mapping over the feature was observed to be \sim 65 m.

19 Oct – Ship continues to work in PMNM priority area. EM 302 suffered a major failure \sim 1800 when it stopped forming receive beams. The system (TRU, HWS) was restarted several times. This problem happened earlier during mapping season in May 2009 while working in similar depths (\sim 1000 – 2000 m). A BIST test did not show any thing malfunctioning. It is thought that this problem is related to the overloading of SIS computer while working in shallower waters where the ping rate is high enough to

overload the SIS computer. The system restarted working after putting the system in PU simulator mode and also changing the minimum and maximum angular coverage.



Screen shot of EM 302 malfunction showing a red triangle in the water column data indicating that no receive beam are being formed.

Overnight ship wrapped up mapping operations around PMNM working area and started transit towards Honolulu, HI.

20 Oct – Continued transit towards Honolulu, HI. Last science watch 1600 – 0000. Multibeam was left on unattended from 21 Oct 0000 – 0730. Arrived off Honolulu, HI \sim 0730 and multibeam operations were ceased.

21 Oct – Arrived Honolulu, HI.

10. Tables of data files collected

\boldsymbol{XBT} / \boldsymbol{CTD} Files Collected during the cruise

Date (GMT)	Time (GMT)	XBT/CTD Filename	Latitude	Longitude	Remarks
10/02/2009	02:30:11	XBT_100109_01	21 11.950N	157 55.740W	Transit
10/02/2009	11:02:36	XBT_100209_02	20 25.8N	157 5.4W	Transit
10/02/2009	16:04:07	XBT_100209_03	20 16.2N	156 34.2W	Transit/Rough sea state
10/02/2009	22:45:33	XBT_100209_04	20 23.068N	155 58.026W	Transit
10/03/2009	04:12:41	XBT_100309_05	20 11.58N	155 21.57W	Transit
10/03/2009	10:15:04	XBT_100309_06	19 40.2N	154 35.4W	Transit
10/03/2009	16:09:16	XBT_100309_07	19 22.2N	153 52.2W	Transit
10/03/2009	23:11:59	XBT_100309_08	19 2.300N	153 54.780W	Wini Seamount/ Sea state test
10/04/2009	04:24:48	XBT_100409_09	19 1.254N	153 45.825W	Wini Seamount/ Sea state test
10/04/2009	10:28:59	XBT_100409_10	18 58.2N	153 58.2W	Wini Seamount/ Preceding line 1
10/04/2009	15:52:29	XBT_100409_11	19 17.4N	153 46.8W	Wini Seamount line 2
10/04/2009	22:07:27	XBT_100409_12	19 11.530N	153 47.180W	Wini Seamount/ Preceding line 7
10/05/2009	04:09:03	XBT_100509_13	18 51.890N	153 55.310W	Wini Seamount/
10/05/2009	10:22:35	XBT_100509_14	18 52.2N	153 48.6W	Wini Seamount
10/05/2009	16:03:29	XBT_100509_15	19 1.8N	123 36.6W	Wini Seamount on line 0020
10/05/2009	22:15:11	CTD_100509_01	19 03.94N	153 29.01W	Wini Seamount preceding line 0025
10/06/2009	04:42:17	XBT_100509_16	18 59.664 N	153 25.309 W	Wini Seamount on line 0030
10/06/2009		XBT_100609_17			Bad Cast
10/06/2009	10:17:52	XBT_100609_18	18 50.4N	153 24W	Wini Seamount line 0034
10/06/2009	16:11:39	XBT_100609_19	18 58.188N	154 1.24W	Wini Seamount line 0042
10/06/2009	22:22:41	CTD_100609_02	19 14.74N	154 07.15W	Transit from Wini Smt to Loihi
10/07/2009	04:27:58	XBT_100709_20	18 15.398 N	154 53.059 W	Transit from Wini Smt to Loihi
10/07/2009	09:53:27	XBT_100709_21	18 53.24 N	155 15.56 W	Above Lo'ihi Crater
10/07/2009	16:27:14	XBT_100709_22	18 39.797 N	155 52.022 W	Kealakekua Bay
10/07/2009	22:18:32	CTD_100709_03	19 32.37N	156 05.89W	Kealakekua Bay
10/08/2009	04:06:30	XBT_100809_23	19 39.412N	156 10.488W	Kealakekua Bay

10/08/2009	10:24:17	XBT_100809_24	18 37.276N	155 54.261W	Kealakekua Bay
10/08/2009	16:05:21	XBT_100809_25	19 24.390N	156 9.452W	Kealakekua Bay
10/08/2009	22:12:59	CTD_100809_04	19 34.44N	156 14.34W	Kealakekua Bay
10/09/2009	04:30:50	XBT_100909_26	19 2.210 N	156 6.576 W	Kealakekua Bay
10/09/2009	10:22:42	XBT_100909_27	19 2.224N	156 9.483W	Kealakekua Bay
10/09/2009	16:16:00	XBT_100909_28	19 54.800N	156 26.22W	Kealakekua Bay
10/09/2009	22:17:25	CTD_100909_05	19 21.99N	156 17.44W	Kealakekua Bay
10/10/2009	04:11:40	XBT_101009_29	18 35.151N	156 5.302W	Kealakekua Bay
10/10/2009	10:11:14	XBT_101009_30	19 29.138N	156 22.374W	Kealakekua Bay
10/10/2009	16:06:12	XBT_101009_31	19 26.982N	156 24.727W	Kealakekua Bay
10/10/2009	22:21:39	CTD_101009_06	18 5.86N	156 16.44W	Kealakekua Bay
10/11/2009	04:10:35	XBT_101109_32	18 44.718N	156 49.700W	Kealakekua Bay
10/11/2009	10:21:50	XBT_101109_33	19 44.587N	156 5.824W	Kealakekua Bay
10/11/2009	16:05:41	XBT_101109_34	19 55.901N	156 31.481 W	Kealakekua Bay
10/16/2009	04:09:38	XBT 101609 35	19 33.901N	130 31.461 W	Kealakekua
			19 55.585N	156 20.019W	Bay/Transit
10/16/2009	10:22:55	XBT_101609_36	20 36.134N	156 53.584W	Wreck site
10/16/2009	10:27:23	XBT_101609_37	20 36.139N	156 52.967W	Wreck site
10/16/2009	16:02:54	XBT_101609_38	20 47.993N	157 43.419W	Transit
10/16/2009	22:42:51	XBT_101609_39	21 9.41309N	158 57.7187W	Transit
10/17/2009	04:18:36	XBT_101709_40	21 26.644N	159 59.208W	Transit
10/17/2009	10:21:47	XBT_101709_41	22 10.425N	160 45.382W	Transit
10/17/2009	16:11:38	XBT_101709_42	22 57.535N	160 37.892W	PMM
10/17/2009	22:20:05	CTD_101709_07	22 20.05N	160 56.36W	PMM
10/18/2009	04:11:59	XBT_101809_43	23 02.041N	160 42.278W	PMM
10/18/2009	10:21:24	XBT_101809_44	22 22.828N	161 1.632W	PMM
10/18/2009	16:14:14	XBT 101809 45	22 55.443N	160 51.274W	PMM
10/18/2009	22:21:50	CTD 101809 08	22 34.87N	161 02.81W	PMM
10/19/2009	04:19:57	XBT 101909 46	22 52 830N	160 58.599W	PMM
10/19/2009	10:20:28	XBT_101909_47	22 35.172N	161 7.621W	PMM
10/19/2009	15:57:21	XBT_101909_48	22 44.374N	160 54.552W	PMM
10/19/2009	22:39:03	CTD_101909_09	22 35.14N	161 03.35W	PMM
10/20/2009	04:17:25	XBT 102009 49	22 50.937N	160 59.801W	PMM
10/20/2009	10:26:04	XBT 102009 50	22 47.419N	160 41.196W	PMM
10/20/2009	16:04:43	XBT 102009 51	22 29.135N	160 46.490W	PMM
10/21/2009	04:27:31				
10/20/2009	22:44:20 04:27:31	XBT_102009_52 XBT_102109_53	21 37.876N 21 24.823N	160 19.3457W 159 30.272W	PMM Transit Home

Multibeam files collected during the cruise

JD	Date (GMT)	File Name	Location	Survey Name	Remarks
275	100209	0000_20091002_030850_EX	In Transit	EX0909_HawaiiIs _Transit	Rough seas
275	100209	0001_20091002_085816_EX	In Transit	EX0909_HawaiiIs _Transit	Not as rough seas beginning of line/ towards end of line rough seas- bad data
275	100209	0002_20091002_145817_EX	In Transit	EX0909_HawaiiIs _Transit	Rough seas, data very bad
275	100209	0003_20091002_171952_EX	In Transit	EX0909_HawaiiIs _Transit	Rough seas
275	100209	0004_20091002_192920_EX	In Transit	EX0909_HawaiiIs _Transit	Moderate seas
275	100209	0005_20091002_211445_EX	In Transit	EX0909_HawaiiIs Transit	Sea state 6
276	100309	0006_20091003_010549_EX	In Transit	EX0909_HawaiiIs Transit	Moderate seas
276	100309	0007_20091003_034436_EX	In Transit	EX0909_HawaiiIs _Transit	Rough seas
276	100309	0008_20091003_074325_EX	In Transit	EX0909_HawaiiIs Transit	Rough seas
276	100309	0009_20091003_133005_EX	In Transit	EX0909_HawaiiIs Transit	Rough Seas
276	100309	0000_20091003_164419_EX	Wini SeaMnt	Wini SeaMnt	Swells >5 ft
276	100309	0000_20091003_232450_EX	Wini SeaMnt	SeaStateLines	Moderate seas
277	100409	0001 20091004 000003 EX	Wini SeaMnt	SeaStateLines	Moderate seas
277	100409	0002 20091004 010542 EX	Wini SeaMnt	SeaStateLines	Moderate seas
277	100409	0003 20091004 021816 EX	Wini SeaMnt	SeaStateLines	Moderate seas
277	100409	0004 20091004 034252 EX	Wini SeaMnt	SeaStateLines	Swells 4-6 ft
277	100409	0005 20091004 045101 EX	Wini SeaMnt	SeaStateLines	Swells 4-6 ft
277	100409	0006 20091004 061112 EX	Wini SeaMnt	SeaStateLines	Swells 4-6 ft
277	100409	0007 20091004 071114 EX	Wini SeaMnt	SeaStateLines	Swells 4-6 ft
277	100409	0008 20091004 082301 EX	Wini SeaMnt	SeaStateLines	Swells 4-6 ft
277	100409	0001_20091004_110818_EX	Wini SeaMnt	Wini Sea Mnt	10 ft seas, wind 20 kts
277	100409	0002_20091004_111226_EX	Wini SeaMnt	Wini Sea Mnt	10 ft seas, wind 20 kts
277	100409	0003_20091004_151508_EX	Wini SeaMnt	Wini Sea Mnt	Turn line
277	100409	0004_20091004_154255_EX	Wini SeaMnt	Wini Sea Mnt	Line heading SW with following seas
277	100409	0005 20091004 185006 EX	Wini SeaMnt	WiniSeamnt	Turn line
277	100409	0006_20091004_191628_EX	Wini SeaMnt	WiniSeamnt	Swells 3-5ft
277	100409	0007_20091004_230428_EX	Wini SeaMnt	WiniSeamnt	Turn Line
277	100409	0008_20091004_23374_EX	Wini SeaMnt	WiniSeamnt	Swells 3-5ft
277	100409	0009_20091004_235955_EX	Wini SeaMnt	WiniSeamnt	Swells 3-5ft
278	100409	0009_20091005_012123_EX	Wini SeaMnt	SeaStateLines	Swells 3-5ft
278	100509	0010_20091005_023244_EX	Wini SeaMnt	WiniSeamnt	Moderate seas
278	100509	0011_20091005_035853_EX	Wini SeaMnt	WiniSeamnt	Moderate seas
278	100509	0012_20091005_040454_EX	Wini SeaMnt	WiniSeamnt	Moderate seas
278	100509	0013_20091005_053210_EX	Wini SeaMnt	WiniSeamnt	Moderate seas
278	100509	0014_20091005_055847_EX	Wini SeaMnt	WiniSeamnt	Moderate seas
278	100509	0015_20091005_072326_EX	Wini SeaMnt	WiniSeamnt	Moderate seas

278	100509	0016 20091005 074748 EX	Wini SeaMnt	WiniSeamnt	Moderate seas
278	100509	0017_20091005_104617_EX	Wini SeaMnt	Wini SeaMnt	Moderate seas – turn line
278	100509	0018_20091005_110734_EX	Wini SeaMnt	Wini SeaMnt	Moderate/heavy seas
278	100509	0019 2091005 144142 EX	Wini SeaMnt	Wini SeaMnt	Moderate seas-turn line
278	100509	0020 20091005 150654 EX	Wini SeaMnt	Wini SeaMnt	Moderate seas
278	100509	0021 20091005 175313 EX	Wini SeaMnt	Wini SeaMnt	Moderate seas
278	100509	0022 20091005 181631 EX	Wini SeaMnt	Wini SeaMnt	Moderate seas
278	100509	0023 20091005 210604 EX	Wini SeaMnt	Wini SeaMnt	Moderate seas
278	100509	0024 20091005 213244 EX	Wini SeaMnt	Wini SeaMnt	Moderate seas
278	100509	0025 20091005 225335 EX	Wini SeaMnt	Wini SeaMnt	Moderate seas
279	100609	0026 20091006 000004 EX	Wini SeaMnt	Wini SeaMnt	Moderate seas
279	100609	0027 20091006 004606 EX	Wini SeaMnt	Wini SeaMnt	Moderate seas
279	100609	0028 20091006 011302 EX	Wini SeaMnt	Wini SeaMnt	Moderate seas
279	100609	0029_200091006_033347_EX	Wini SeaMnt	Wini SeaMnt, Turn Line	Moderate seas
279	100609	0030 20091006 035641 EX	Wini SeaMnt	Wini SeaMnt	Moderate seas
279	100609	0031_20091006_060127_EX	Wini SeaMnt	Wini SaMnt, Turn line	Moderate seas
279	100609	0032_20092006_062541_EX	Wini SeaMnt	Wini SeaMnt	Moderate seas
279	100609	0033_20092006_082543_EX	Wini SeaMnt	Wini SaMnt, Turn line	Moderate seas
279	100609	0034_20091006_084543_EX	Wini SeaMnt	Wini SeaMnt	Moderate seas
279	100609	0035_20091006_103404_EX	Wini SeaMnt	Wini SeaMnt	Moderate seas-transit to holiday lines
279	100609	0036_20091006_115856_EX	Wini SeaMnt	Wini SeaMnt	Holiday lines – Mod. Seas
279	100609	0037_20091006_134224_EX	Wini SeaMnt	Wini SeaMnt	Holiday line - turn
279	100609	0038_20091006_134727_EX	Wini SeaMnt	Wini SeaMnt	Holiday line
279	100609	0039_20091006_153116_EX	Wini SeaMnt	Wini SeaMnt	Holiday line - turn
279	100609	0040_20091006_153451_EX	Wini SeaMnt	Wini SeaMnt	Holiday line
279	100609	0041_20091006_155736_EX	Wini SeaMnt	Wini SeaMnt	Holiday line – turn
279	100609	0042_20091006_155958_EX	Wini SeaMnt	Wini SeaMnt	Holiday line
279	100609	0043_20091006_184004_EX	Wini SeaMnt	Wini SeaMnt	Holiday Line – Turn
279	100609	0044_20091006_184228_EX	Wini SeaMnt	Wini SeaMnt	Holiday line
279	100609	0045_20091006_191619_EX	Wini SeaMnt	Wini SeaMnt	Holiday line - Turn
279	100609	0046_20091006_191904_EX	Wini SeaMnt	Wini SeaMnt	Holiday line
279	100609	0047_20091006_201542_EX	Wini SeaMnt	Wini SeaMnt	Holiday line
279	100609	0010_20091006_202029_EX	In Transit	EX0909_HawaiiIs _Transit	Transit to Loihi
279	100609	0011_20091006_232300_EX	In Transit	EX0909_HawaiiIs _Transit	Transit to Loihi
280	100709	0012_20091007_000115_EX	In Transit	EX0909_HawaiiIs _Transit	Transit to Loihi
280	100709	0013_20091007_003715_EX	In Transit	EX0909_HawaiiIs _Transit	Strange 'C' structure in the backscatter data
280	100709	0014_20091007_023923_EX	In Transit	EX0909_HawaiiIs _Transit	Transit to Loihi
280	100709	0015_20091007_003715s_EX	In Transit	EX0909_HawaiiIs _Transit	Transit to Loihi
280	100709	0016_20091007_031453_EX	In Transit	EX0909_HawaiiIs _Transit	Turn line before Loihi
280	100709	0017_20091007_063801_EX	Loihi SeaMnt	EX0909_HawaiiIs _Transit	First Loihi line/wcd file
280	100709	0018_20091007_081733_EX	Loihi SeaMnt	EX0909_HawaiiIs _Transit	Loihi – turn line
280	100709	0019_20091007_083336_EX	Loihi SeaMnt	EX0909_HawaiiIs	Second Loihi MS line

				Transit	
280	100709	0020_20091007_090038_EX	Loihi SeaMnt	EX0909_HawaiiIs Transit	Broke line to turn into center of crater
280	100709	0021_20091007_090225_EX	Loihi SeaMnt	EX0909_HawaiiIs Transit	Line over crater west to
280	100709	0022_20091007_091744_EX	Loihi SeaMnt	EX0909_HawaiiIs Transit	Turn line
280	100709	0023_20091007_092107_EX	Loihi SeaMnt	EX0909_HawaiiIs Transit	Second line over crater east to west
280	100709	0024_20091007093603_EX	Loihi SeaMnt	EX0909_HawaiiIs Transit	Loihi Seamount turn line
280	100709	0025_20091007_093958_EX	Loihi SeaMnt	EX0909_HawaiiIs _Transit	Leaving Loihi Seamount south
280	100709	0026_20091007_104833_EX	In Transit	EX0909_HawaiiIs Transit	Turn line to transit Big Island
280	100709	0027_20091007_111954_EX	In Transit	EX0909_HawaiiIs Transit	Transit line to Kealakekua Bay
280	100709	0028_20091007_135205_EX	In Transit	EX0909_HawaiiIs Transit	Transit line to Kealakekua Bay
280	100709	0029_20091007_135701_EX	In Transit	EX0909_HawaiiIs _Tranist	Transit line to Kealakekua Bay
280	100709	0000_20091007_160407_EX	Kealakekua	EX0909_Kealakek ua_Bay	Kealakekua Bay Survey
280	100709	0001_20091007_16656_EX	Kealakekua	EX0909_Kealakek ua_Bay	Kealakekua Bay Survey
280	100709	0002_20091007_190019_EX	Kealakekua	EX0909_Kealakek ua_Bay	Kealakekua Bay Survey
280	100709	0003_20091007_220612_EX	Kealakekua	EX0909_Kealakek ua_Bay	This line is a mistake and does not need to be converted into Caris.
280	100709	0004_20091007_230029_EX	Kealakekua	EX0909_Kealakek ua Bay	Kealakekua Bay Survey
281	100809	0005_20091008_000010_EX	Kealakekua	EX0909_Kealakek ua_Bay	Kealakekua Bay Survey
281	100809	0006_20091008_014330_EX	Kealakekua	EX0909_Kealakek ua_Bay	Kealakekua Bay Survey
281	100809	0007_20091008_021104_EX	Kealakekua	EX0909_Kealakek ua_Bay	Kealakekua Bay Survey
281	100809	0008_20091008_081106_EX	Kealakekua	EX0909_Kealakek ua_Bay	Kealakekua Bay Survey
281	100809	0009_20091008_102720_EX	Kealakekua	EX0909_Kealakek ua_Bay	Kealakekua Bay Survey
281	100809	0010_20091008_105404_EX	Kealakekua	EX0909_Kealakek ua_Bay	Kealakekua Bay Survey
281	100809	0011_20091008_124815_EX	Kealakekua	EX0909_Kealakek ua_Bay	Kealakekua Bay Survey
281	100809	0012_20091008_184814_EX	Kealakekua	EX0909_Kealakek ua_Bay	Kealakekua Bay Survey
281	100809	0013_20091008_191801_EX	Kealakekua	EX0909_Kealakek ua_Bay	Kealakekua Bay Survey
281	100809	0014_20091008_193905_EX	Kealakekua	EX0909_Kealakek ua_Bay	Kealakekua Bay Survey
281	100809	0015_20091008_230002_EX	Kealakekua	EX0909_Kealakek ua_Bay	Kealakekua Bay Survey
282	100909	0016_20091008_011123_EX	Kealakekua	EX0909_Kealakek ua_Bay	Kealakekua Bay Survey
282	100909	0017_20091009_071120_EX	Kealakekua	EX0909_Kealakek ua_Bay	Kealakekua Bay Survey
282	100909	0018_20091009_072235_EX	Kealakekua	EX0909_Kealakek	Kealakekua Bay Survey

				ua_Bay	
282	100909	0019_20091009_074514_EX	Kealakekua	EX0909_Kealakek ua Bay	Kealakekua Bay Survey
282	100909	0020_20091009_134514_EX	Kealakekua	EX0909_Kealakek ua Bay	Kealakekua Bay Survey
282	100909	0021_20091009_154908_EX	Kealakekua	EX0909_Kealakek ua Bay	Kealakekua Bay Survey
282	100909	0022_20091009_160954_EX	Kealakekua	EX0909_Kealakek ua Bay	Kealakekua Bay Survey
282	100909	0023_20091009_215324_EX	Kealakekua	EX0909_Kealakek ua Bay	Kealakekua Bay Survey
282	100909	0024_20091009_231111_EX	Kealakekua	EX0909_Kealakek ua Bay	Kealakekua Bay Survey
283	101009	0025_20091010_004934_EX	Kealakekua	EX0909_Kealakek ua_Bay	Kealakekua Bay Survey
283	101009	0026_20091010_042454_EX	Kealakekua	EX0909_Kealakek ua_Bay	Kealakekua Bay Survey
283	101009	0027_20091010_044701_EX	Kealakekua	EX0909_Kealakek ua_Bay	Kealakekua Bay Survey
283	101009	0028_20091010_104655_EX	Kealakekua	EX0909_Kealakek ua_Bay	Kealakekua Bay Survey
283	101009	0029_20091010_124116_EX	Kealakekua	EX0909_Kealakek ua_Bay	Kealakekua Bay Survey
283	101009	0030_20091010_130233_EX	Kealakekua	EX0909_Kealakek ua_Bay	Kealakekua Bay Survey
283	101009	0031_20091010_203311_EX	Kealakekua	EX0909_Kealakek ua_Bay	Kealakekua Bay Survey
283	101009	0032_20091010_231004_EX	Kealakekua	EX0909_Kealakek ua_Bay	Kealakekua Bay Survey
284	101109	0033_20091011_000052_EX	Kealakekua	EX0909_Kealakek ua_Bay	Kealakekua Bay Survey
284	101109	0034_20091011_010527_EX	Kealakekua	EX0909_Kealakek ua_Bay	Kealakekua Bay Survey
284	101109	0035_20091011_010858_EX	Kealakekua	EX0909_Kealakek ua_Bay	Kealakekua Bay Survey
284	101109	0036_20091011_032930_EX	Kealakekua	EX0909_Kealakek ua_Bay	Kealakekua Bay Survey
284	101109	0037_20091011_034014_EX	Kealakekua	EX0909_Kealakek ua_Bay	Kealakekua Bay Survey
284	101109	0038_20091011_094011_EX	Kealakekua	EX0909_Kealakek ua_Bay	Kealakekua Bay Survey
284	101109	0039_20091011_115910_EX	Kealakekua	EX0909_Kealakek ua_Bay	Kealakekua Bay Survey
284	101109	0040_20091011_120131_EX	Kealakekua	EX0909_Kealakek ua_Bay	Kealakekua Bay Survey
284	101109	0041_20091011_144946_EX	Kealakekua	EX0909_Kealakek ua_Bay	Kealakekua Bay Survey
284	101109	0042_20091011_150651_EX	Kealakekua	EX0909_Kealakek ua_Bay	Kealakekua Bay Survey
284	101109	0043_20091011_180317_EX	Kealakekua	EX0909_Kealakek ua_Bay	Kealakekua Bay Survey
284	101109	0044_20091011_180339_EX	Kealakekua	EX0909_Kealakek ua_Bay	Kealakekua Bay Survey
284	101109	0045_20091011_180933_EX	Kealakekua	EX0909_Kealakek ua_Bay	Kealakekua Bay Survey
284	101109	0046_20091011_183548_EX	Kealakekua	EX0909_Kealakek ua_Bay	Kealakekua Bay Survey
284	101109	0047_20091011_190247_EX	Kealakekua	EX0909_Kealakek ua_Bay	Kealakekua Bay Survey
284	101109	0048_20091011_205902_EX	Kealakekua	EX0909_Kealakek	Kealakekua Bay Survey

				ua_Bay	
284	101109	0049_20091011_213954_EX	Kealakekua	EX0909_Kealakek	Disregard this line; no
204	101109	0049_20091011_213934_EX	Rediakekua	ua_Bay	need to convert in Caris.
289	101609	0030_20091016_021714_EX	In Transit	EX0909_HawaiiIs _Transit	Kealakekua Bay/Transit
289	101609	0031_20091016_044349_EX	In Transit	EX0909_HawaiiIs _Transit	In Transit to wreck site
289	101609	0032_20091016_084814_EX	In Transit	USS Bluegill	Wreck Line
289	101609	0033_20091016_090241_EX	In Transit	USS Bluegill	Wreck Line
289	101609	0034_20091016_095123_EX	In Transit	USS Bluegill	Wreck Line
289	101609	0035_20091016_095906_EX	In Transit	USS Bluegill	Wreck Line
289	101609	0036_20091016_104045_EX	In Transit	USS Bluegill	Wreck Line
289	101609	0037_20091016_105229_EX	In Transit	USS Bluegill	Wreck Line
289	101609	0038_20091016_111927_EX	In Transit	USS Bluegill	Wreck Line
289	101609	0039_20091016_112255_EX	In Transit	USS Bluegill	Wreck Line
289	101609	0040_20091016_113131_EX	In Transit	USS Bluegill	Wreck Line
289	101609	0041_20091016_113616_EX	In Transit	USS Bluegill	Wreck Line
289	101609	0042_20091016_113937_EX	In Transit	USS Bluegill	Wreck Line
289	101609	0043_20091016_115727_EX	In Transit	USS Bluegill	Wreck Line
289	101609	0044_20091016_175732_EX	In Transit	EX0909_Hawaii Is_Transit	Transit to PMM area
290	101709	0045_20091017_235734_EX	In Transit	EX0909_Hawaii Is_Transit	Transit to PMM area
290	101709	0046_20091017_055728_EX	In Transit	EX0909_Hawaii Is_Transit	Transit to PMM area
290	101709	0000_20091017_100629_EX	In Transit	EX0909_PMM	Transit to PMM
290	101709	0001_20091017_112609_EX	PMM	EX0909_PMM	PMM Survey
290	101709	0002_20091017_165214_EX	PMM	EX0909_PMM	PMM Survey
290	101709	0003_20091017_170909_EX	PMM	EX0909_PMM	PMM Survey
290	101709	0004_20091017_231225_EX	PMM	EX0909_PMM	PMM Survey
290	101709	0005_20091017_232952_EX	PMM	EX0909_PMM	PMM Survey
291	101809	0006_20091018_000009_EX	PMM	EX0909_PMM	PMM Survey
291	101809	0007_20091018_043845_EX	PMM	EX0909_PMM	PMM Survey
291	101809	0008_20091018_045509_EX	PMM	EX0909_PMM	PMM Survey
291	101809	0009_20091018_103849_EX	PMM	EX0909_PMM	PMM Survey
291	101809	0010_20091018_110243_EX	PMM	EX0909_PMM	PMM Survey
291	101809	0011_20091018_170246_EX	PMM	EX0909_PMM	PMM Survey
291	101809	0012_20091018_175051_EX	PMM	EX0909_PMM	PMM Survey
291	101809	0013_20091018_181201_EX	PMM	EX0909_PMM	PMM Survey
291	101809	0014_20091018_230544_EX	PMM	EX0909_PMM	PMM Survey
291	101809	0015_20091018_235958_EX	PMM	EX0909_PMM	PMM Survey
292	101909	0016_20091019_003110_EX	PMM	EX0909_PMM	PMM Survey
292	101909	0017_20091019_005604_EX	PMM	EX0909_PMM	PMM Survey
292	101909	0018_20091019_060601_EX	PMM	EX0909_PMM	PMM Survey
292	101909	0019_20091019_062409_EX	PMM	EX0909_PMM	PMM Survey
292	101909	0020_20091019_113100_EX	PMM	EX0909_PMM EX0909_PMM	PMM Survey
292 292	101909 101909	0021_20091019_113609_EX 0022_20091019_123731_EX	PMM PMM	EX0909_PMM EX0909_PMM	PMM Survey
292	101909	0022_20091019_123731_EX 0023_20091019_124748_EX			PMM Survey
292	101909	0023_20091019_124748_EX 0024_20091019_140045_EX	PMM	EX0909_PMM EX0909_PMM	PMM Survey
292	101909		PMM	EX0909_PMM EX0909_PMM	PMM Survey
292		0025_20091019_140330_EX	PMM	EX0909_PMM EX0909_PMM	PMM Survey PMM Survey
292	101909	0027 20091019 152025 EX	PMM	L V MOMO DRARA	1) (/ (/ ()

292	101909	0029_20091019_164028_EX	PMM	EX0909_PMM	PMM Survey
292	101909	0030_20091019_171403_EX	PMM	EX0909_PMM	PMM Survey
292	101909	0031_20091019_182611_EX	PMM	EX0909_PMM	PMM Survey
292	101909	0032 20091019 183402 EX	PMM	EX0909_PMM	PMM Survey
292	101909	0033 20091019 194052 EX	PMM	EX0909 PMM	PMM Survey
292	101909	0034 20091019 194833 EX	PMM	EX0909 PMM	PMM Survey
292	101909	0035 20091019 205041 EX	PMM	EX0909 PMM	PMM Survey
292	101909	0036 20091019 210018 EX	PMM	EX0909 PMM	PMM Survey
292	101909	0037 20091019 222454 EX	PMM	EX0909 PMM	PMM Survey
292	101909	0038 20091019 232558 EX	PMM	EX0909 PMM	PMM Survey
293	102009	0039 20091020 000002 EX	PMM	EX0909 PMM	PMM Survey
293	102009	0040_20091020_005159_EX	PMM	EX0909_PMM	PMM Survey
293	102009	0041 20091020 010120 EX	PMM	EX0909_PMM	PMM Survey
293	102009	0042 20091020 023445 EX	PMM	EX0909_PMM	PMM Survey
293	102009	0043 20091020 024431 EX	PMM	EX0909_PMM	PMM Survey
293	102009	0044_20091020_040645_EX	PMM	EX0909_PMM	PMM Survey
293	102009	0045_20091020_080513_EX	PMM	EX0909_PMM	PMM Survey
293	102009	0046_20091020_104036_EX	PMM	EX0909_PMM	PMM Survey
293	102009	0047_20091020_104305_EX	PMM	EX0909_PMM	PMM Survey
293	102009	0048_20091020_123937_EX	PMM	EX0909_PMM	PMM Survey
293	102009	0047_20091020_172824_EX	In Transit	EX0909_Hawaii Is_Transit	Moderate seas
293	102009	0048_20091020_173451_EX	In Transit	EX0909_Hawaii Is_Transit	Moderate seas
293	102009	0049_20091020_233451_EX	In Transit	EX0909_Hawaii Is_Transit	Moderate seas
294	102109	0050_20091021_000002_EX	In Transit	EX0909_Hawaii Is_Transit	Moderate seas
294	102109	0051_20091021_060006_EX	In Transit	EX0909_Hawaii Is_Transit	Moderate seas
294	102109	0052_20091021_100157_EX	In Transit	EX0909_Hawaii Is_Transit	Moderate seas
				•	

11. Acknowledgements

Several personnel and organizations contributed heavily towards successful completion of this cruise. The efforts of ship board mapping team and ship's staff and crew is greatly appreciated in running day to day operations effectively, efficiently and most importantly safely. Mapping team will specially like to thank CO (CDR Pica), OPSO (Lt Verplanck) and crew of Okeanos Explorer for their guidance, help and assistance to run the mapping operations during this cruise. Margo Edwards (University of Hawaii, Hawaii Mapping Research Group), Joyce Miller (Joint Institude for Marine and Atmospheric Research), John Rooney (The Pacific Islands Benthic Habitat Mapping Center), Kayleen Keller (The Papahānaumokuākea Marine National Monument) and Jonathan Weiss (University of Hawaii) contributions to identify the areas that were mapped during this cruise are appreciated. Steve Hammond (NOAA), Jim Gardner (University of New Hampshire) and Elizabeth Lobecker (NOAA) provided necessary shore support.

12. References

- [1] Mashkoor Malik, Nicola Verplanck, Elaine Stuart and Colleen Peters, Internal report, NOAA ship Okeanos Explorer Mapping systems readiness report, 2009.
- [2] John McDonough and Capt Michael S. Davany, EX 0909 Legs 1-4, Mapping field trials V-VIII, Hawaiian Islands Cruise instructions, NOAA Ship Okeanos Explorer August 21 November 15, 2009.
- [3] Elaine Stuart, Catalina Martinez, Nicola Verplanck, Colleen Peters, Andrea LeBarage, Tyanne Faulkes, Heather Jackson, Frederico Garcia-Uribe and Jack Payyete, 2009, NOAA Ship Okeanos Explorer Cruise report, EX0909-Leg 2 Sept 12-26, 2009, Honolulu, HI to Honolulu, HI.
- [4] Julia E. Hammer, Michelle L. Coombs, Patrick J. Shamberger, Jun-Ichi Kimura, 2006. Submarine sliver in North Kona: A window into the early magmatic and growth history of Hualalai Volcano, Hawaii. Journal of Volcanology and Geothermal Research, Volume 151, Issues 1-3, 1 March, Pages 157-188
- [5] Hawaii Research Mapping Group (HMRG) multibeam data synthesis around Hawaiian islands. http://www.soest.hawaii.edu/HMRG/index.php. Accessed August 2009.
- [6] Christian de Moustier, 2001, Field evaluation of sounding accuracy in deep water multibeam swath bathymetry, Oceans 2001, MTS/IEEE conference and exhibition, Honolulu, HI.
- [7] Webb Pinner, NOAA Internal report, Dynamic Positioning Report, October 14, 2009.
- [8] Amante, C. and B. W. Eakins, ETOPO1 1 Arc-Minute Global Relief Model: Procedures, Data Sources and Analysis. NOAA Technical Memorandum NESDIS NGDC-24, 19 pp, March 2009. http://www.ngdc.noaa.gov/mgg/global/global.html. Accessed August, 2009.

13. Appendices

Appendix A: EM 302 PU Parameters

Appendix B: Map sheets

Appendix A: EM 302 PU Parameters

```
#* SIMRAD90
#// Database Parameters
                                                                                 [1][0]
                                                          #} Position
#// Seafloor Information System
#// Kongsberg Maritime AS
                                                          #{ Input Formats #// Format input settings.
#// Saved: 2009.08.28 20:32:34
                                                            #* Attitude
                                                                              [0][0]
                                                            #* MK39 Mod2 Attitude, [0] [0]
#// Build info:
                                                            #* ZDA Clock
                                                                                 [1][1]
#* SIS:
                 [Version: 3.6.1, Build: 174,
                                                            #* HDT Heading
                                                                                  [0][0]
DBVersion 16.0 CD generated: Tue Nov 11
                                                                                   [0][0]
                                                            #* SKR82 Heading
15:39:05 2008]
                                                            #* DBS Depth
                                                                                 [1][0]
[Fox ver = 1.6.29]
                                                           #* DBT Depth
                                                                                 [1][0]
[db ver = 16, proc = 16.0]
                                                           #* EA500 Depth
                                                                                 [0][0]
[OTL = 4.0.-95]
                                                           #* ROV. depth
                                                                                [1][0]
                                                           #* Height, special purp [1] [0]
[ACE ver = 5.5]
[Coin ver = 2.4.4]
                                                            #* Ethernet AttVel
                                                                                [0][0]
[Simage ver = 1.6.2a]
                                                          #} Input Formats
[Dime ver = DIME v0.9]
[STLPort ver = 513]
                                                        #} COM1
[FreeType ver = 2.1.9]
                                                        #{ COM2 #// Link settings.
[TIFF ver = 3.8.2]
[GeoTIFF ver = 1230]
[GridEngine ver = 2.3.0]
                                                          #{ Com. settings #// Serial line parameter
                                                      settings.
#* Language
                   [3] #// Current language, 1-
                                                            #* Baud rate:
                                                                              [19200]
Norwegian, 2-German, 3-English, 4-Spanish
                                                           #* Data bits
                                                                              [8]
                                                           #* Stop bits:
                                                                              [1]
#* Type
                 [302]
                                                            #* Parity:
                                                                             [NONE]
#* Serial no.
                                                          #} Com. settings
                  [101]
#* Number of heads
                      [2]
#* System descriptor [50331648] #// 03000000
                                                          #{ Position #// Position input settings.
                                                            #* None
                                                                              [0][1]
                                                            #* GGK
                                                                              [0][0]
                                                            #* GGA
                                                                              [0][0]
*********
                                                            #* GGA RTK
                                                                                  [0][0]
                                                           #* SIMRAD90
#// Installation parameters
                                                                                  [0][0]
                                                          #} Position
#{ Input Setup #// All Input setup parameters
                                                          #{ Input Formats #// Format input settings.
                                                            #* Attitude
                                                                              [1][1]
 #{ COM1 #// Link settings.
                                                            #* MK39 Mod2 Attitude, [0] [0]
                                                           #* ZDA Clock
                                                                                 [0][0]
   #{ Com. settings #// Serial line parameter
                                                            #* HDT Heading
                                                                                  [0][0]
settings.
                                                            #* SKR82 Heading
                                                                                   [0][0]
                        [9600]
     #* Baud rate:
                                                            #* DBS Depth
                                                                                 [0] [0]
     #* Data bits
                                                            #* DBT Depth
                       [8]
                                                                                 [0][0]
     #* Stop bits:
                                                           #* EA500 Depth
                       [1]
                                                                                 [0][0]
     #* Parity:
                                                           #* ROV. depth
                      [NONE]
                                                                                [0] [0]
                                                           #* Height, special purp [0] [0]
   #} Com. settings
                                                            #* Ethernet AttVel
                                                                                [0][0]
   #{ Position #// Position input settings.
                                                          #} Input Formats
     #* None
                       [1][0]
     #* GGK
                       [1][0]
                                                        #} COM2
     #* GGA
                       [1][1]
     #* GGA RTK
                                                        #{ COM3 #// Link settings.
                           [1] [0]
```

```
#* SKR82 Heading
                                                                                    [0][0]
   #{ Com. settings #// Serial line parameter
                                                            #* DBS Depth
                                                                                  [1][0]
settings.
                                                            #* DBT Depth
                                                                                  [1][0]
     #* Baud rate:
                        [4800]
                                                            #* EA500 Depth
                                                                                   [0][0]
     #* Data bits
                       [8]
                                                            #* ROV. depth
                                                                                  [1] [0]
     #* Stop bits:
                       [1]
                                                            #* Height, special purp [1] [0]
     #* Parity:
                      [NONE]
                                                            #* Ethernet AttVel
                                                                                  [0][0]
   #} Com. settings
                                                           #} Input Formats
   #{ Position #// Position input settings.
                                                         #} COM4
     #* None
                       [1][1]
     #* GGK
                                                         #{ UDP2 #// Link settings.
                        [1][0]
     #* GGA
                        [1][0]
     #* GGA RTK
                           [1] [0]
                                                           #{ Com. settings #// Serial line parameter
     #* SIMRAD90
                           [1][0]
                                                       settings.
   #} Position
                                                            #// N/A
                                                           #} Com. settings
   #{ Input Formats #// Format input settings.
     #* Attitude
                       [0][0]
                                                           #{ Position #// Position input settings.
     #* MK39 Mod2 Attitude, [1] [0]
                                                             #* None
                                                                               [1][1]
     #* ZDA Clock
                                                            #* GGK
                          [0][0]
                                                                               [1][0]
     #* HDT Heading
                                                            #* GGA
                                                                               [1][0]
                           [1][1]
     #* SKR82 Heading
                                                            #* GGA RTK
                                                                                   [1][0]
                            [0][0]
                                                            #* SIMRAD90
     #* DBS Depth
                          [1][0]
                                                                                   [1][0]
     #* DBT Depth
                                                           #} Position
                          [1] [0]
     #* EA500 Depth
                           [0][0]
     #* ROV. depth
                                                           #{ Input Formats #// Format input settings.
                          [1] [0]
                                                            #* Attitude
     #* Height, special purp [1] [0]
                                                                               [0][0]
     #* Ethernet AttVel
                                                            #* MK39 Mod2 Attitude, [0] [0]
                          [0][0]
                                                            #* ZDA Clock
   #} Input Formats
                                                                                  [0][0]
                                                            #* HDT Heading
                                                                                   [0][0]
 #} COM3
                                                            #* SKR82 Heading
                                                                                    [0][0]
                                                            #* DBS Depth
                                                                                  [0][0]
 #{ COM4 #// Link settings.
                                                            #* DBT Depth
                                                                                  [0][0]
                                                            #* EA500 Depth
                                                                                  [1][0]
   #{ Com. settings #// Serial line parameter
                                                            #* ROV. depth
                                                                                  [0] [0]
settings.
                                                            #* Height, special purp [0] [0]
     #* Baud rate:
                        [9600]
                                                            * Ethernet AttVel
                                                                                  [0][0]
     #* Data bits
                                                           #} Input Formats
                       [8]
     #* Stop bits:
                       [1]
     #* Parity:
                      [NONE]
                                                         #} UDP2
   #} Com. settings
                                                         #{ UDP3 #// Link settings.
   #{ Position #// Position input settings.
     #* None
                       [1][1]
                                                           #{ Com. settings #// Serial line parameter
     #* GGK
                        [1][0]
                                                       settings.
     #* GGA
                        [1][0]
                                                            #// N/A
     #* GGA RTK
                                                           #} Com. settings
                           [1] [0]
     #* SIMRAD90
                           [1] [0]
   #} Position
                                                           #{ Position #// Position input settings.
                                                            #* None
                                                                               [0][1]
                                                            #* GGK
   #{ Input Formats #// Format input settings.
                                                                               [0][0]
     #* Attitude
                       [0][0]
                                                            #* GGA
                                                                               [0][0]
     #* MK39 Mod2 Attitude, [0] [0]
                                                            #* GGA RTK
                                                                                   [0][0]
     #* ZDA Clock
                                                             #* SIMRAD90
                          [0][0]
                                                                                   [0][0]
     #* HDT Heading
                           [0][0]
                                                           #} Position
```

```
#* None
                                                                               [0][0]
   #{ Input Formats #// Format input settings.
                                                             #* GGK
                                                                               [0][0]
     * Attitude
                       [0][0]
                                                             #* GGA
                                                                               [0][0]
     #* MK39 Mod2 Attitude, [0] [0]
                                                            #* GGA RTK
                                                                                   [0][0]
     #* ZDA Clock
                          [0][0]
                                                            #* SIMRAD90
                                                                                   [0][0]
     #* HDT Heading
                                                           #} Position
                           [1][0]
     #* SKR82 Heading
                            [0][0]
     #* DBS Depth
                          [1][0]
                                                           #{ Input Formats #// Format input settings.
     #* DBT Depth
                                                            * Attitude
                          [1][0]
                                                                               [0][0]
     #* EA500 Depth
                                                            #* MK39 Mod2 Attitude, [0] [0]
                           [0][0]
     #* ROV. depth
                                                            #* ZDA Clock
                          [1][0]
                                                                                  [0] [0]
     #* Height, special purp [1] [0]
                                                            * #* HDT Heading
                                                                                   [0][0]
     #* Ethernet AttVel
                          [0][0]
                                                            #* SKR82 Heading
                                                                                    [0][0]
   #} Input Formats
                                                            #* DBS Depth
                                                                                  [0][0]
                                                            #* DBT Depth
                                                                                  [0][0]
 #} UDP3
                                                            #* EA500 Depth
                                                                                  [0][0]
                                                            #* ROV. depth
                                                                                  [0][0]
 #{ UDP4 #// Link settings.
                                                            #* Height, special purp [0] [0]
                                                            #* Ethernet AttVel
                                                                                 [1][1]
   #{ Com. settings #// Serial line parameter
                                                           #} Input Formats
settings.
     #// N/A
                                                           #{ Attitude Velocity settings #// Only
   #} Com. settings
                                                       relevant for UDP5 on EM122, EM302 and
                                                       EM710, currently
   #{ Position #// Position input settings.
                                                            #* Attitude 1
                                                                                [1][1]
                                                            #* Attitude 2
     #* None
                       [0] [1]
                                                                                [1][0]
     #* GGK
                                                            #* Use Ethernet 2
                        [0][0]
                                                                                  [1][1]
     #* GGA
                        [0][0]
                                                            #* Port:
                                                                              [5602]
     #* GGA RTK
                           [0][0]
                                                            #* IP addr.:
                                                                               [192.168.2.20]
     #* SIMRAD90
                           [0][0]
                                                            #* Net mask:
                                                                                [255.255.255.0]
   #} Position
                                                           #} Attitude Velocity settings
   #{ Input Formats #// Format input settings.
                                                         #} UDP5
     #* Attitude
                       [1][0]
     #* MK39 Mod2 Attitude, [0] [0]
     #* ZDA Clock
                          [0][0]
                                                         #{ Misc. #// Misc. input settings.
     #* HDT Heading
                                                           #* External Trigger [1] [0]
                           [1][0]
     #* SKR82 Heading
                            [0][0]
                                                         #} Misc.
     #* DBS Depth
                          [1][0]
     #* DBT Depth
                          [1][0]
                                                       #} Input Setup
     #* EA500 Depth
                           [0][0]
     #* ROV. depth
                          [1][0]
                                                       #{ Output Setup #// All Output setup parameters
     #* Height, special purp [1] [0]
     #* Ethernet AttVel
                          [0][0]
                                                         #* PU broadcast enable [1][1]
   #} Input Formats
                                                         #* Log watercolumn to s [1] [1]
 #} UDP4
                                                         #{ Host UDP1 #// Host UDP1 Port: 16100
 #{ UDP5 #// Link settings.
                                                           #{ Datagram subscription #//
                                                            #* Depth
                                                                               [0][0]
   #{ Com. settings #// Serial line parameter
                                                            #* Raw range and beam a [0] [0]
                                                            #* Seabed Image
settings.
                                                                                  [0][0]
     #// N/A
                                                            #* Central Beams
                                                                                  [0] [0]
                                                             #* Position
   #} Com. settings
                                                                               [0][0]
                                                             #* Attitude
                                                                               [0][0]
   #{ Position #// Position input settings.
                                                            * Heading
                                                                                [0][0]
```

```
#* Height
                                                           #* Height
                      [0][0]
                                                                              [0][1]
                                                           #* Clock
   #* Clock
                      [0][0]
                                                                             [0][0]
   #* Single beam echosoun [0] [0]
                                                           #* Single beam echosoun [0] [1]
   #* Sound Speed Profile [0] [1]
                                                           #* Sound Speed Profile [0] [1]
   ** Runtime Parameters [0][1]
                                                           ** Runtime Parameters [0] [0]
   #* Installation Paramet [0] [1]
                                                           #* Installation Paramet [0] [1]
                                                           #* BIST Reply
   #* BIST Reply
                        [0][1]
                                                                                [0] [0]
                                                           #* Status parameters [0] [0]
   * Status parameters [0] [1]
   #* PU Broadcast
                                                           #* PU Broadcast
                         [0][0]
                                                                                 [0][0]
   #* Stave Display
                                                           #* Stave Display
                        [0][0]
                                                                                [0][0]
   #* Water Column
                                                           #* Water Column
                          [0][0]
                                                                                  [0][0]
   #* Internal, Range Data [0] [0]
                                                           #* Internal, Range Data [0] [0]
                                                           #* Internal, Scope Data [0] [1]
   #* Internal, Scope Data [0] [0]
 #} Datagram subscription
                                                         #} Datagram subscription
#} Host UDP1
                                                       #} Host UDP3
#{ Host UDP2 #// Host UDP2 Port: 16101
                                                        #{ Host UDP4 #// Host UDP4 Port 16103
 #{ Datagram subscription #//
                                                         #{ Datagram subscription #//
   #* Depth
                                                           #* Depth
                      [1][1]
                                                                              [1][0]
   #* Raw range and beam a [1] [1]
                                                           #* Raw range and beam a [1] [0]
   #* Seabed Image
                                                           ** Seabed Image
                         [1][1]
                                                                                 [1][0]
   #* Central Beams
                                                           #* Central Beams
                         [1] [0]
                                                                                 [1][0]
   #* Position
                                                           #* Position
                      [1][1]
                                                                              [1] [0]
   #* Attitude
                      [1][1]
                                                           * Attitude
                                                                              [1][0]
   * Heading
                      [1][1]
                                                           * Heading
                                                                              [1] [0]
   #* Height
                      [1] [1]
                                                           #* Height
                                                                              [1][0]
                                                           #* Clock
   #* Clock
                     [1][1]
                                                                             [1][0]
   #* Single beam echosoun [1] [1]
                                                           #* Single beam echosoun [1] [0]
   #* Sound Speed Profile [0] [1]
                                                           #* Sound Speed Profile [1] [0]
   ** Runtime Parameters [0][1]
                                                           ** Runtime Parameters [1] [0]
   #* Installation Paramet [0] [1]
                                                           #* Installation Paramet [1] [0]
   #* BIST Reply
                                                           #* BIST Reply
                        [1][1]
                                                                                [1] [0]
   * Status parameters [0][1]
                                                           * Status parameters [1] [0]
   #* PU Broadcast
                                                           #* PU Broadcast
                         [1] [0]
                                                                                 [1] [0]
   #* Stave Display
                                                           * Stave Display
                        [0][1]
                                                                                [1][0]
   #* Water Column
                                                           * Water Column
                          [0][1]
                                                                                 [1][0]
   #* Internal, Range Data [1] [0]
                                                           #* Internal, Range Data [1] [0]
   #* Internal, Scope Data [1] [0]
                                                           #* Internal, Scope Data [1] [0]
 #} Datagram subscription
                                                         #} Datagram subscription
#} Host UDP2
                                                       #} Host UDP4
#{ Host UDP3 #// Host UDP3 Port: 16102
                                                        #{ Watercolumn #// Host UDP4 Port 16103
 #{ Datagram subscription #//
                                                         #{ Datagram subscription #//
   #* Depth
                      [0][1]
                                                           #* Depth
                                                                             [1][0]
   #* Raw range and beam a [0] [0]
                                                           #* Raw range and beam a [1] [0]
   #* Seabed Image
                                                           ** Seabed Image
                         [0][0]
                                                                                 [1][0]
   #* Central Beams
                         [0][0]
                                                           #* Central Beams
                                                                                 [1][0]
   #* Position
                                                           #* Position
                      [0][0]
                                                                              [1] [0]
   #* Attitude
                                                           #* Attitude
                      [0][1]
                                                                              [1][0]
   #* Heading
                       [0][0]
                                                           #* Heading
                                                                              [1][0]
```

```
#* Clock
                       [1][0]
                                                        Sensor Roll Scaling:
                                                           #} COM2
     #* Single beam echosoun [1] [0]
     #* Sound Speed Profile [1] [0]
     ** Runtime Parameters [1][0]
                                                         #} Motion Sensor Settings
     #* Installation Paramet [1] [0]
     #* BIST Reply
                                                         #{ Active Sensors #//
                          [1][0]
     #* Status parameters [1] [0]
                                                           #* APS
                                                                             [0] [COM1] #// Position:
     #* PU Broadcast
                                                           #* ARO
                                                                              [2] [COM2] #// Motion:
                          [1][0]
     #* Stave Display
                                                           #* AHE
                                                                              [2] [COM2] #// Motion:
                          [1][0]
     #* Water Column
                                                           #* AHS
                                                                              [3] [COM3] #// Heading:
                           [1][1]
     #* Internal, Range Data [1] [0]
                                                         #} Active Sensors
     #* Internal, Scope Data [1] [0]
   #} Datagram subscription
                                                       #} Settings
 #} Watercolumn
                                                        #{ Locations #// All location parameters
#} Output Setup
                                                         #{ Location offset (m) #//
#{ Clock Setup #// All Clock setup parameters
                                                           #{ Pos, COM1: #//
                                                             #* P1X
                                                                               [0.00] \# / / Forward(X)
 #{ Clock #// All clock settings.
                                                             #* P1Y
                                                                               [0.00] #// Starboard (Y)
   ** Source:
                      [1] #// External ZDA
                                                             #* P1Z
                                                                               [0.00] #// Downward (Z)
                                                           #} Pos, COM1:
Clock
   #* 1PPS Clock Synch. [1] [1]
   #* Offset (sec.):
                                                           #{ Pos, COM3: #//
                                                             #* P2X
                                                                               [0.00] \# / / Forward(X)
 #} Clock
                                                             #* P2Y
                                                                               [0.00] #// Starboard (Y)
#} Clock Setup
                                                             #* P2Z
                                                                               [0.00] #// Downward (Z)
                                                           #} Pos, COM3:
#{ Settings #// Sensor setup parameters
                                                           #{ Pos, COM4/UDP2: #//
 #{ Positioning System Settings #// Position
                                                             #* P3X
                                                                               [0.00] \# / / Forward(X)
related settings.
                                                             #* P3Y
                                                                               [0.00] #// Starboard (Y)
                                                             #* P3Z
                                                                               [0.00] #// Downward (Z)
   #{ COM1 #// Positioning System Ports:
                                                           #} Pos, COM4/UDP2:
     #* P1T
                      [1] #// Datagram
     #* P1M
                       [0] #// Enable position
                                                           #{ TX Transducer: #//
motion correction
                                                             #* S1X
                                                                               [6.147] #// Forward (X)
     #* P1D
                       [0.000] #// Position
                                                             #* S1Y
                                                                               [1.822] #// Starboard (Y)
                                                                               [6.796] #// Downward
delay (sec.):
                                                             #* S1Z
     #* P1G
                       [WGS84] #// Datum:
                                                        (Z)
     #* P1O
                       [1] #// Enable
                                                           #} TX Transducer:
     #* Pos. qual. indicator [] #//
   #} COM1
                                                           #{ RX Transducer: #//
                                                             #* S2X
                                                                               [2.497] #// Forward (X)
 #} Positioning System Settings
                                                             #* S2Y
                                                                               [2.481] #// Starboard (Y)
                                                             #* S2Z
                                                                               [6.790] #// Downward
 #{ Motion Sensor Settings #// Motion related
settings.
                                                           #} RX Transducer:
   #{ COM2 #// Motion Sensor Ports:
                                                           #{ Attitude 1, COM2: #//
     #* MRP
                        [RP] #// Rotation
                                                             #* MSX
                                                                                [0.00] \# / / Forward(X)
(POSMV/MRU)
                                                             #* MSY
                                                                                [0.00] #// Starboard (Y)
     #* MSD
                        [0] #// Motion Delay
                                                             #* MSZ
                                                                                [0.00] #// Downward
(msec.):
                                                       (Z)
```

#* MAS

[1.00] #// Motion

#* Height

[1][0]

```
#} Attitude 1, COM2:
                                                       #{ ROV. Specific #// All ROV specific
                                                       parameters
   #{ Attitude 2, COM3: #//
     #* NSX
                       [0.00] \# / / Forward(X)
                                                         #{ Depth/Pressure Sensor #//
     #* NSY
                       [0.00] #// Starboard (Y)
                                                           #* DSF
                                                                             [1.00] #// Scaling:
     #* NSZ
                       [0.00] #// Downward
                                                           #* DSO
                                                                              [0.00] #// Offset:
                                                           #* DSD
                                                                              [0.00] \# / / Delay:
(Z)
   #} Attitude 2, COM3:
                                                           #* DSH
                                                                              [NI] #// Disable Heave
                                                       Sensor
   #{ Waterline: #//
                                                         #} Depth/Pressure Sensor
     #* WLZ
                        [1.838] #// Downward
                                                       #} ROV. Specific
(Z)
   #} Waterline:
                                                       #{ System Parameters #// All system parameters
 #} Location offset (m)
                                                         #{ System Gain Offset #//
#} Locations
                                                           #* GO1
                                                                             [0.0] #// BS Offset (dB)
                                                         #} System Gain Offset
#{ Angular Offsets #// All angular offset
parameters
                                                         #{ Opening angles #//
                                                           #* S1S
                                                                             [0] #// TX Opening angle:
                                                           #* S2S
 #{ Offset angles (deg.) #//
                                                                             [1] #// RX Opening angle:
                                                         #} Opening angles
   #{ TX Transducer: #//
     #* S1R
                       [0.0] #// Roll
                                                       #} System Parameters
     #* S1P
                      [0.00] #// Pitch
     #* S1H
                       [359.98] #// Heading
   #} TX Transducer:
   #{ RX Transducer: #//
                                                       #// Runtime parameters
     #* S2R
                       [0.0] #// Roll
     #* S2P
                      [0.00] #// Pitch
     #* S2H
                       [.03] #// Heading
                                                       #{ Sounder Main #//
   #} RX Transducer:
                                                         #{ Sector Coverage #//
   #{ Attitude 1, COM2: #//
     #* MSR
                        [0.00] #// Roll
                                                           #{ Max. angle (deg.): #//
     #* MSP
                       [-0.70] #// Pitch
                                                             #* MPA
                                                                                [70] #// Port
                       [0.00] #// Heading
                                                                                [70] #// Starboard
     #* MSG
                                                             #* MSA
   #} Attitude 1, COM2:
                                                           #} Max. angle (deg.):
   #{ Attitude 2, COM3: #//
                                                           #{ Max. Coverage (m): #//
     #* NSR
                       [0.00] #// Roll
                                                             #* MPC
                                                                                [5000] #// Port
     #* NSP
                       [0.00] #// Pitch
                                                             #* MSC
                                                                                [5000] #// Starboard
     #* NSG
                       [0.00] #// Heading
                                                           #} Max. Coverage (m):
   #} Attitude 2, COM3:
                                                           #* ACM
                                                                              [1] #// Angular Coverage
   #{ Stand-alone Heading: #//
                                                       mode: AUTO
     #* GCG
                       [0.00] #// Heading
                                                           #* BSP
                                                                             [2] #// Beam Spacing:
   #} Stand-alone Heading:
                                                       HIDENS EQDIST
 #} Offset angles (deg.)
                                                         #} Sector Coverage
#} Angular Offsets
                                                         #{ Depth Settings #//
                                                           #* FDE
                                                                             [4700] #// Force Depth
                                                       (m)
```

```
#* MID
                     [500] #// Min. Depth (m):
   #* MAD
                      [6000] #// Max. Depth
                                                         #{ Normal incidence sector #//
                                                           #* TCA
                                                                             [12] #// Angle from nadir
(m):
   #* DSM
                      [0] #// Dual swath mode:
                                                       (deg.):
OFF
                                                         #} Normal incidence sector
   #* PMO
                      [0] #// Ping Mode:
AUTO
   #* FME
                      [1] #// FM enable
                                                         #{ Mammal protection #//
 #} Depth Settings
                                                           #* TXP
                                                                             [0] #// TX power level
                                                       (dB): Max.
 #{ Stabilization #//
                                                           #* SSR
                                                                             [0] #// Soft startup ramp
   #* YPS
                     [1] #// Pitch stabilization
                                                       time (min.):
   #* TXA
                      [3] #// Along Direction
                                                         #} Mammal protection
(deg.):
                                                       #} Filter and Gains
   #{ Yaw Stabilization #//
                                                       #{ Data Cleaning #//
                        [2] #// Mode: REL.
     #* YSM
                                                         * Active rule:
                                                                            [AUTOMATIC1] #//
MEAN HEADING
                                                         #{ AUTOMATIC1 #//
     #* YMA
                        [300] #// Heading:
                                                           #* PingProc.maxPingCountRadius
     #* HFI
                      [1] #// Heading filter:
                                                       [10]
                                                           #* PingProc.radiusFactor
MEDIUM
   #} Yaw Stabilization
                                                       [0.050000]
                                                           #* PingProc.medianFactor
 #} Stabilization
                                                       [1.500000]
#} Sounder Main
                                                           #* PingProc.beamNumberRadius
                                                           #* PingProc.sufficientPointCount
#{ Sound Speed #//
                                                       [40]
                                                           #* PingProc.neighborhoodType
 #{ Sound Speed at Transducer #//
   #* SHS
                     [0] #// Source SENSOR
                                                       [Elliptical]
   #* SST
                     [14672] #// Sound Speed
                                                           #* PingProc.timeRule.use
(dm/sec.):
   #* Sensor Offset (m/sec [0.0] #//
                                                           #* PingProc.overhangRule.use
   #* Filter (sec.):
                      [5] #//
                                                       [false]
 #} Sound Speed at Transducer
                                                           #* PingProc.medianRule.use
                                                       [false]
#} Sound Speed
                                                           #* PingProc.medianRule.depthFactor
                                                       [0.050000]
#{ Filter and Gains #//
                                                           #* PingProc.medianRule.minPointCount
 #{ Filtering #//
                                                           #* PingProc.quantileRule.use
   #* SFS
                     [2] #// Spike Filter
                                                       [false]
                                                           #* PingProc.quantileRule.quantile
Strength: MEDIUM
   #* PEF
                     [2] #// Penetration Filter
                                                       [0.100000]
Strength: MEDIUM
                                                           #* PingProc.quantileRule.scaleFactor
   #* RGS
                     [1] #// Range Gate:
                                                       [6.000000]
NORMAL
                                                           #* PingProc.quantileRule.minPointCount
   #* SLF
                     [1] #// Slope
                                                       [40]
   #* AEF
                     [1] #// Aeration
                                                           #* GridProc.minPoints
   #* STF
                     [1] #// Sector Tracking
   #* IFF
                    [1] #// Interference
                                                           #* GridProc.depthFactor
                                                       [0.200000]
 #} Filtering
                                                           #* GridProc.removeTooFewPoints
 #{ Absorption Coefficient #//
                                                       [false]
   #* ABC
                      [5.718] #// 31.5 kHz
                                                           * #* GridProc.surfaceFitting.surfaceDegree
 #} Absorption Coefficient
                                                       [1]
```

```
#* GridProc.surfaceFitting.tukeyConstant
                                                           #* GridProc.surfaceAngleRule.use
[6.000000]
                                                       [false]
   #* GridProc.surfaceFitting.maxIteration
                                                           #* GridProc.surfaceAngleRule.minAngle
                                                       [20.000000]
[10]
   #* GridProc.surfaceFitting.convCriterion
                                                           #* SonarProc.use
[0.010000]
                                                       [false]
   #* GridProc.surfaceDistanceDepthRule.use
                                                           #* SonarProc.gridSizeFactor
[false]
                                                           #* SonarProc.mergerType
Grid Proc. surface Distance Depth Rule. depth Factor\\
                                                       [Average]
                                                           #* SonarProc.interpolatorType
[0.050000]
   #* GridProc.surfaceDistancePointRule.use
                                                       [TopHat]
                                                           #* SonarProc.interpolatorRadius
[false]
                                                           #* SonarProc.fillInOnly
GridProc.surfaceDistancePointRule.scaleFactor
[1.000000]
                                                       [true]
   #* GridProc.surfaceDistanceUnitRule.use
                                                         #} AUTOMATIC1
[false]
                                                         #{ Seabed Image Processing #//
GridProc.surfaceDistanceUnitRule.scaleFactor
                                                           #* Seabed Image Process [1] [0]
[1.000000]
                                                         #} Seabed Image Processing
   #* GridProc.surfaceDistanceStDevRule.use
                                                       #} Data Cleaning
[false]
                                                       #{ Advanced param. #//
GridProc.surfaceDistanceStDevRule.scaleFactor
                                                       #} Advanced param.
```

[2.000000]

Appendix B: Map sheets

Several products were constructed based on the data collected during this cruise to provide a synopsis of mapping activities. The map sheets are provided below:

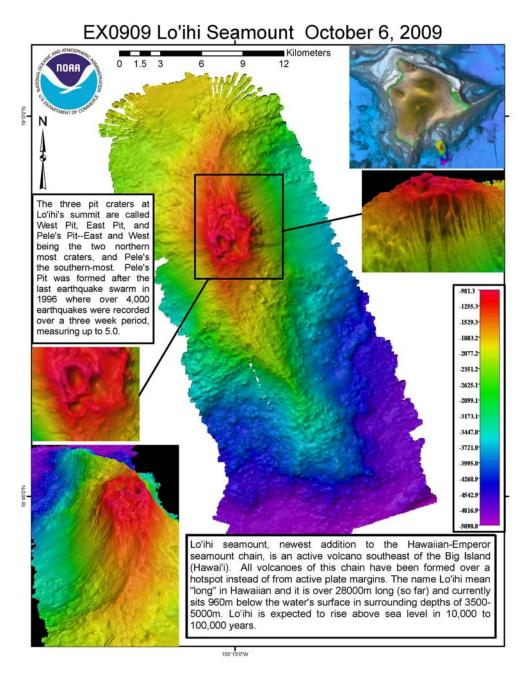


Figure B1: Map sheet showing Loihi seamount. Data credit: NOAA Okeanos Explorer. Map sheet created by Elaine Stuart.

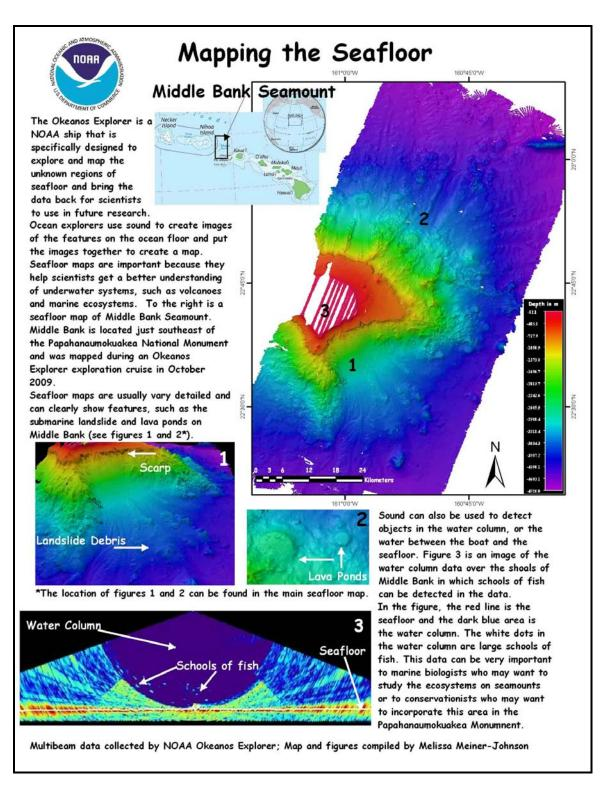


Figure B2: A poster compiled by Melissa Johnson showing the mapping around Middle Bank seamount – a PMNM priority area.

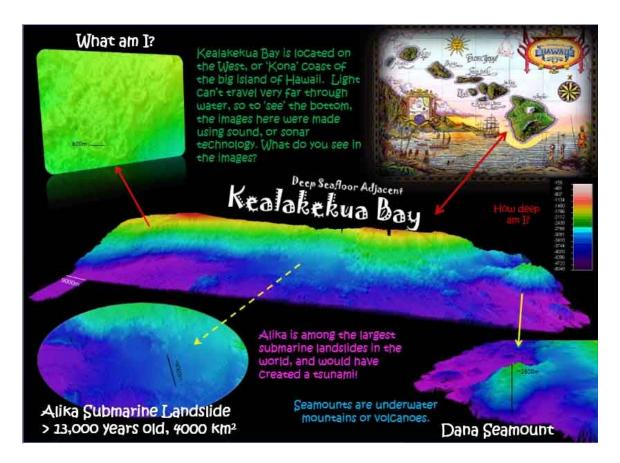


Figure B3: A map sheet with audience focus on school going children, compiled by Kelly Elliot and Lillian Stuart showing few of interesting features in vicinity of Kealakekua Bay mapping area.