

NOAA SHIP OKEANOS EXPLORER R-337

"America's Ship for Ocean Exploration"

EX0909 Mapping Field Trials

Leg 2

Necker Ridge

September 12-26, 2009 Honolulu, HI to Honolulu, HI

CRUISE REPORT

By

Elaine Stuart, Catalina Martinez, Nicola Verplanck, Colleen Peters, Andrea LeBarage, Tyanne Faulkes, Heather Jackson, Frederico Garcia-Uribe and Jack Payyete



1. Purpose

The purpose of the cruise report is to briefly describe the data acquisition and processing without going into very detailed setup of the multibeam and ancillary sensors. For details about setup of the various equipment / sensors please refer to 'NOAA Ship Okeanos Explorer Readiness Report' which can be obtained from the ship.

2. Participating personnel

CDR Joe Pica
Catalina Martinez
LT Nicola Verplanck
Elaine Stuart
Colleen Peters
Andrea LeBarge
Tyanne Faulkes
Heather Jackson
Frederico Garcia-Uribe
Jack Payyete

Ship's Commanding Officer
Expedition coordinator
Field Operations Officer
Senior Survey Technician
Senior Survey Technician
Mapping watch stander

3. Mapping sonar setup

NOAA Okeanos Explorer (EX) is equipped with a 30 kHz Kongsberg EM 302 multibeam sonar and a 3.5 kHz Knudsen sub-bottom profiler (SBP 3260). During this cruise EM 302 bottom bathymetric and backscatter data were collected. Additional water column data logging was turned on where interesting features were observed in the water column.

The ship used a POS MV ver. 4 to record and correct the multibeam data for any motion. C-NAV GPS system provided DGPS correctors with position accuracy expected to be better than 2.0m.

All the corrections (motion, sound speed profile, sound speed at sonar head, draft, sensor offsets) are applied during real time data acquisition in SIS ver. 1.04. XBT casts (Deep Blue, max depth 760 m) were taken every 6 hours (0000, 0600, 1200 and 1800 local time) and in between if needed. XBT cast data were converted to SIS compliant format using NOAA Velocwin ver. 8.92 Plus.

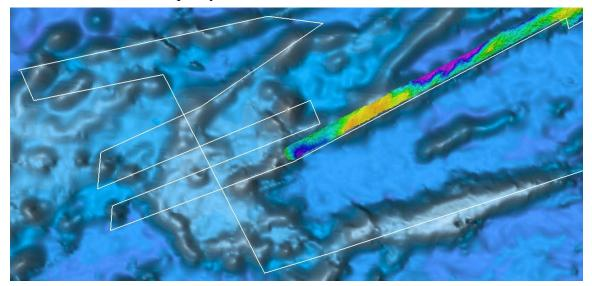
During July 2009 the ship reported one of the transmit boards defective. Upon arrival of the ship in Honolulu, HI on September 3rd, the replacement transit board was installed and the defective board replaced. The Built In System Test (BIST) results conducted after installation in Pearl Harbor show all tests passed and the replacement board as fully functional—although with high noise levels (between 70-75dB)—which were attributed to interference from being in a major port. No further tests were performed at that time with the understanding that another BIST and multiple TX noise levels would be done once the ship was away from Pearl Harbor. Soon after departing Honolulu, HI on

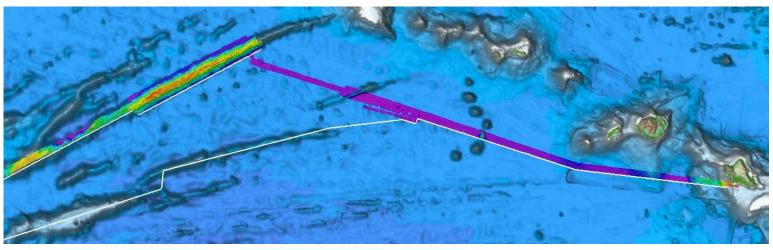
September 12th, the BIST was performed as well as the multiple TX noise level tests, the BIST giving good results and the TX noise showing low levels between 45-55dB.

Data acquisition plan

The data were collected during transit from Honolulu, HI to working grounds (12-14 September) and from the working grounds (September 21-25) in vicinity of Necker Ridge. Data acquisition in the working grounds was carried out 14-21 of September, 2009. On September 25, the ship collected data over two reported wrecks while conducting small boat operations on the western side of O'ahu.

The lines were planned to run parallel alongside previous data with nominal line spacing of 5000-6000m traveling southwest down Necker Ridge. The lines run to the west of Necker Ridge were drawn to explore as many different features as possible over a large area (reconnaissance mapping), instead of acquiring 100% bottom coverage, finishing with a cross line for data quality assurance.





Figures 1 and 2: Overview showing the line plans created down the southern side of Necker Ridge, the lines run to the west of the Ridge, and the transit line to the Hawaiian island of O'ahu.

A patch test was completed on 14 September in the northern section of Necker Ridge. The last patch test was carried out in on 25 August in the same location, the purpose being to compare the data before and after the bad transmit board was replaced. In May 2009, the initial patch test was performed for the field season and similar results were obtained for this patch test. The track lines used for the patch test are tabulated in Table 1. Roll, pitch, navigation time delay, and heading offsets were run during current patch test. Only roll, pitch and navigation time delay offsets were checked in the former two patch tests, see all three patch test results in Table 2.

Date (GMT)	Line	Start (GMT)	Stop (GMT)	Sound Velocity	SOG (Knots)	Hdg	Seas	Comments
091509	0000_20090915_031554_EX	0315	0457	XBT_11	8	325	2-3	Upslope
091509	0001_20090915_045735_EX	0457	0516	XBT_11	9.5	N/A	2-3	Turn
091509	0002_20090915_051631_EX	0516	0700	XBT_11	8	140	2-3	Downslope
091509	0003_20090915_070025_EX	0700	0727	XBT_11	8	N/A	2-3	Turn
091509	0004_20090915_072748_EX	0727	1032	XBT_11	4	325	2-3	Upslope
091509	0005_20090915_103254_EX	1032	1046	XBT_11	2.6	N/A	2-3	Turn
091509	0006_20090915_104622_EX	1046	1415	XBT_11	4	140	2-3	Downslope
091509	0007_20090915_141555_EX	1415	1538	XBT_12	11	330	2-3	Transit
091509	0008_20090915_153819_EX	1538	1603	XBT_12	8	4	2-3	Yaw Test Line
091509	0009_20090915_160300_EX	1603	1633	XBT_12	8	151	2-3	Transit
091509	0010_20090915_163334_EX	1633	1651	XBT_12	9	4	2-3	Yaw Test Line
091509	0011_20090915_165359_EX	1651	1800	XBT_12	9	N/A	2-3	Transit to Survey
091509	0012_20090915_205537_EX	2055	2117	XBT_13	10.5	007	2-3	Yaw Correction
091509	0013_20090915_211709_EX	2117	2141	XBT_13	8	N/A	2-3	Turn
091509	0014_20090915_214110_EX	2141	2314	XBT_13	9.8	180	2-3	Yaw Correction

Table 1: Survey lines utilized for the patch test

Patch Tests Results	Roll	Pitch	Navigation time	Heading
May 2009 results	0	-0.7	0	
August 2009 results	0	-0.7	0	
September 2009 results	0	-0.7	0	0

Table 2: Patch test results

Data acquisition and processing:

Angular offsets are tabulated as below. For complete processing unit setup (PU Setup) utilized for the cruise, please refer to Appendix A.

	Roll	Pitch	Heading
Tx Transducer	0.0	0.0	359.98
Rx Transducer	0.0	0.0	0.03
Attitude	0	-0.7	0.0

Table 3: Angular offsets for Transmit (TX) and Receive (RX) transducer.

Onboard processing of bathymetric data was done in CARIS HIPS ver. 6.1 during which the data were cleaned in 'Swath Editor' and 'Subset Editor'. No tidal corrections were applied during post processing, however, no appreciable differences were observed between different lines by not applying tidal corrections. A nominal grid cell size of 50 m was chosen for the bathymetric grids.

The cross line yielded a favorable comparison between two (Lines 16 & 35) of the five main scheme lines. The other two (Line 23, and Lines 28 & 29) saw differences in spots of up to six meters in 2500m of water.

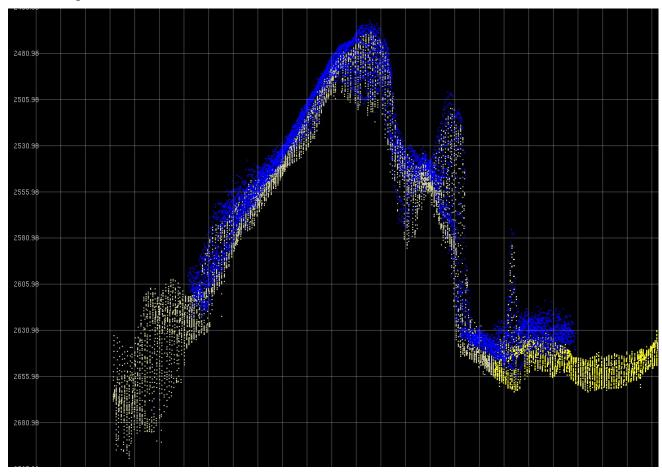


Figure 3: Screengrab of subset editor in CARIS HIPS showing the difference between the cross line (blue) and the main scheme lines (yellow and white). Image credit: NOAA

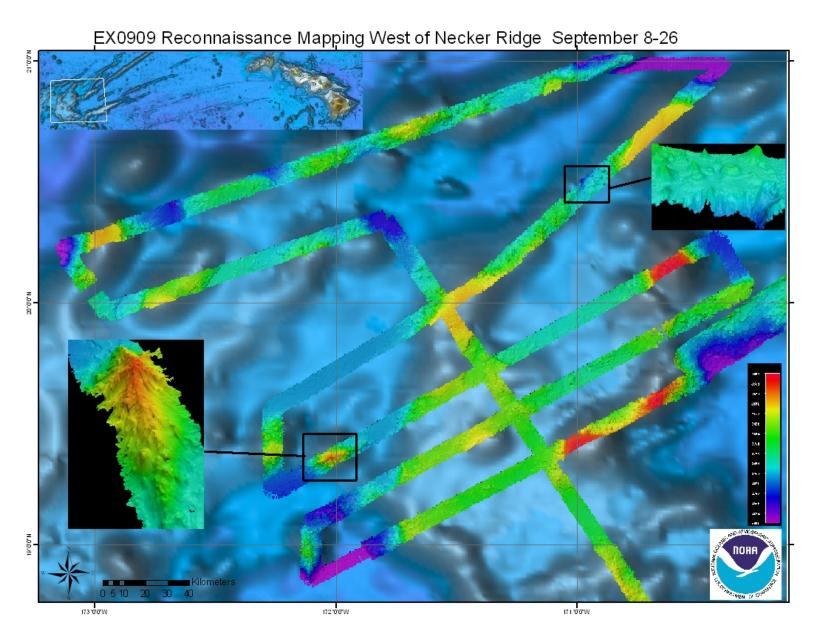


Figure 4: Images of the final grids (at 50 m) cell size resolution of the reconnaissance area West of Necker Ridge. Shown are insets of a few of the interesting features observed in the data. A 1000m seamount is found in 2600m of water as well as an example of some dynamic topography of a shallow channel that cuts away into a deeper canyon.

4. Cruise Calendar

		S	September 2009	1		
Mon	Tue	Wed	Thu	Fri	Sat	Sun
	8 Sailing delayed for VSAT repairs. MTN personnel arrive.	9 Alongside at Ford Island. MTN repairing VSAT.	Alongside at Ford Island. MTN repairing VSAT.	Alongside at Ford Island. MTN repairing VSAT.	Depart Ford Island, Pearl Harbor to test VSAT off coast of Oahu. Begin transit to Necker Ridge.	Continue transit to Necker Ridge.
14 Continue transit to Necker Ridge. Conduct patch test.	Finished patch test. Began mapping Necker Ridge.	Continue mapping Necker Ridge and the area to the west.	17 Continue mapping area to west of Necker Ridge.	Continue mapping area to west of Necker Ridge.	Continue mapping area to west of Necker Ridge.	20 Continue mapping area to west of Necker Ridge. Deep CTD cast.
21 Begin transit. Mapping Horizon Guyot.	Continue transit.	23 Continue transit.	24 Continue transit.	25 Arrive and begin mapping wreck sites at West O'ahu.	26 Arrive at Pearl Harbor. End of Cruise.	

5. Daily cruise log

(ALL TIMES LOCAL HDT)

8-11 September 2009

Sailing delayed for VSAT repairs, ship alongside at Ford Island. Three MTN personnel onboard to fix machinery within dome. Watch standing interns have arrived on board and await departure.

12 September 2009

0930 ~ depart Ford Island, Pearl Harbor to conduct VSAT test offshore of Oahu, HI. 0830-1400 ~ conducted orientation, multibeam, and XBT training, with deployment of first cast, to watch standing interns. 1630 ~ Small boat transfer of two out of three MTN

personnel after the day's successful VSAT testing. 2100 ~ begin mapping watches on transit to Necker Ridge in an effort to obtain coverage from former transit lines to and from these working grounds.

13 September 2009

Continued transit to Necker Ridge. 0900 ~ noticed a serious lag in the real time data going into SCS data from not updating properly. The ET's looked into it and noticed the C drive was full. Shut down SCS to clear out drive and then resumed data acquisition at 1200. Multibeam data quality has improved from last cruise's transit with the replacement of the defective board. Data also shows good overlap with previous data.

14 September 2009

Continued transit to Necker Ridge and patch test site. The CNAV position going into the POS/MV began to become uneven, showing that the errors seen in this area are still present as with the previous cruise. The C-NAV reception from WAAS satellite is poor because where the ship is working, it has limited coverage but the POS/MV is still showing position accuracy within 1-2 m when exceeding the ship's user defined accuracy parameters, and this small number will not affect accuracy of the multibeam. A 10 m sound velocity error was observed in the transit data, both in the previous and current data. Difference in degrees between the TSG temperature sensor and the last profile information taken has remained consistent at one to two degrees but because the ship is transiting over such a large distance during a day, sound velocity profiles are going to vary a great deal. Since 10 m only represents 2% of the data at this depth, it was considered unnecessary to take XBTs more than every six hours. 1700 ~ began patch test.

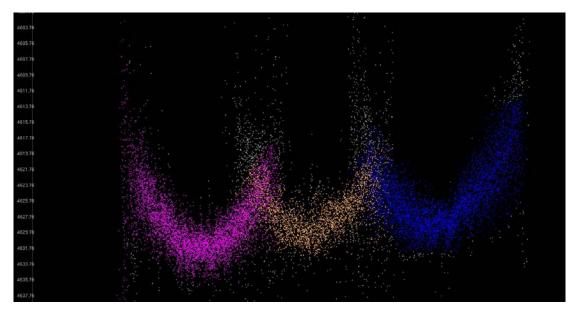
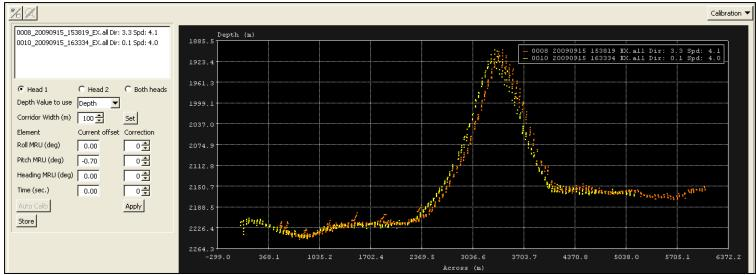
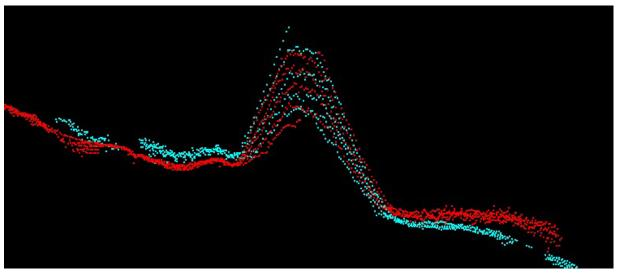


Figure 5: Screen grab of the sound velocity error. The pink, orange, and blue colors show sounding points from the current line as well as lines from previous transits, and the grey represent points that were manually rejected in the HIPS subset editor (water depth approximately 4600m).

15 September, 2009

0700 ~ finished patch test and began mapping operations along Necker Ridge. Upon initial processing of the patch test data, a -1.1 degree heading offset was observed. PS Mashkoor Malik was notified at UNH, who enlisted the help of Dr. Jim Gardner, who both agreed that this was an unusually large offset. They also both concluded that a second heading test, using the same yaw test lines, should be run with this offset applied, as well as finding another "linear" feature on a flat surface at some point during the cruise for another test. After the heading lines were rerun with the -1.1 offset, the data still required a new offset of 0.7, which showed that applying an offset was not solving this problem. Additionally, when the data was processed in Caris, a large difference of 20-25m was noticed in the outer beams between the two lines. The heading offset was





Figures 6 and 7: Top – The calibration screen in SIS showing the offset in the heading lines. Bottom – The heading lines in Caris subset editor after the -1.1 degree offset had been applied in SIS.

changed back to zero and the ship resumed mapping along Necker Ridge. After the first lines had been processed along the Ridge, ribbing artifacts were still present in the outer beams. The same amount of error was observed as initially detected from the first lines run along Necker Ridge on August 26th of 2-10m. Since the results of the patch test found that no offsets needed to be applied, it seems unlikely that it is a heading or roll artifact. PS Malik will contact Kongsberg rep. Jared Harris for additional insight into this problem and to see whether or not this could be an issue within SIS or the TRU.

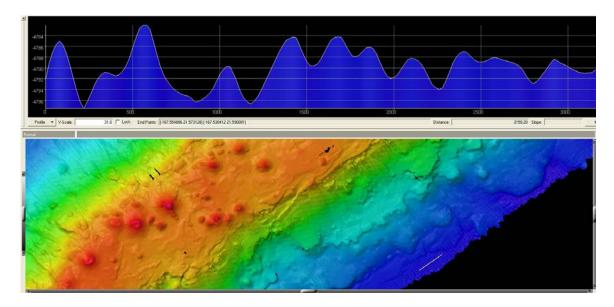


Figure 8: Ribbing artifacts seen in Fledermaus.

16 September, 2009

The midnight XBT repeatedly got an error message which prevented a successful cast. The cause was found to be a ground fault in the wires which the ET's were able to troubleshoot and fix the next morning. Thus both the midnight and 6am cast were not conducted, and the 6m sound velocity profile from the previous data was still applied in SIS. At around 10 am, the XBT cable was fixed, and a successful XBT was completed and entered in SIS. A CTD cast was begun at 1215 pm to 800m and applied to the data at 1:30 pm. CTD's will be done daily at noon for the duration of mapping operations in the Necker Ridge area for training purposes. 2100 ~ Finished collecting data along Necker Ridge and began exploring the area to the west.

17 September, **2009**

Continued mapping exploration west of Necker Ridge. 1930 ~ EM302 beginning to have problems tracking the bottom (bubble sweep down issues) from ship heading into the seas. The sea state was 4-6ft. Data collected was not the best quality until 2200 when ship turned onto the next line.

18 September 2009

Continue mapping west of Necker Ridge. 0145-0215 ~ two complete navigation dropouts in SIS and POS/MV where all indicator field and lights turned red from CNAV

losing its lock on the WAAS satellite. After a few moments, accuracy parameters in POSView resumed to normal green status. Attitude data took the longest to return within accuracy parameters at 0236. 1110-1130 ~ three PPS time synchronization outages in SIS. The ET's looked it and concluded that this problem is linked to the CNAV position outages that have been taking place recently since precision timing comes with position data from the CNAV satellite. The ship is currently in between the two CNAV satellites and will continue to have trouble getting reliable position information until the ship turns back towards Honolulu.

19 September 2009

Continue mapping west of Necker Ridge.

20 September, 2009

Continue mapping west of Necker Ridge. 0600 ~ noticed that SCS position did not match position on the bridge because sensor information not updating properly in SCS. ET's looked into it and rebooted the SQL database server and position updated properly in SCS afterwards. 0830-1130 ~ a deep CTD cast was performed to a depth of 4200m and a XBT directly afterwards to compare the profiles. The comparison yielded results

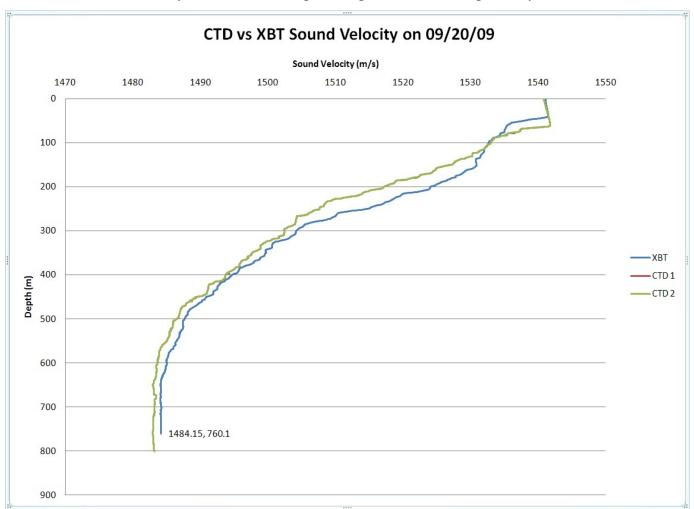


Figure 9: Comparison between XBT & CTD sound velocity measurements.

of up to 8 m/s difference, which most likely was the result from the casts not being taken exactly at the same time from the same spot. Another CTD/SVP comparison will be done with tomorrow's cast at noon with the addition of these two components if possible. After the casts were complete, the ship began the cross line that covers four of the six mainscheme lines.

21 September, 2009

Continue mapping the cross line and beginning transit back towards O'ahu around 0100 over Horizon Guyot (or Tablemount) to the south of Necker Ridge. A successful XBT was conducted while the CTD was traveling down to 800m which resulted in a much closer overall comparison of 0-2m/s.

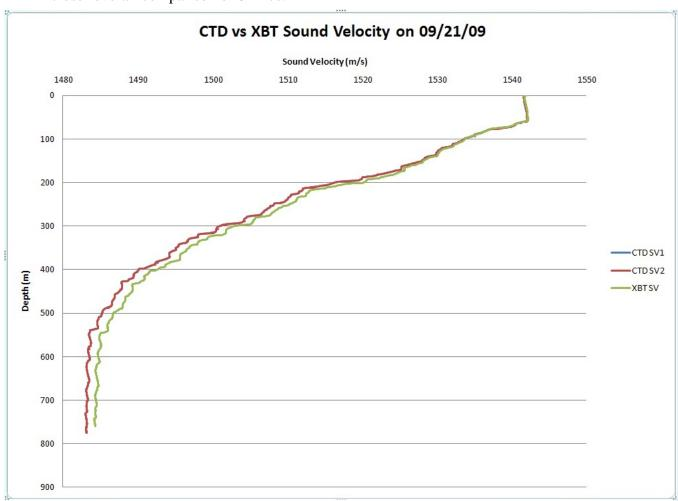


Figure 10: The results of the CTD/XBT comparison done on 9/21/09.

22 September, 2009

Continue transit. 1000 ~ Ship transit ahead of schedule so turned around and collected 100 NM more of data (50 NM in each direction) in the area of Wisconsin Seamount.

23 September, **2009**

Continue transit. 0915 Tom Steptka from EEB called to troubleshoot the SCS sensor delay problem. 1025 shut down ACQ in SCS to monitor CPU usage when SCS is not running. Had to reboot server to get ACQ to start up again; SCS and ACQ restarted at 1045. 1125 Troubleshooting ended with no definitive answer to the problem. Instructed to watch CPU usage next time there is a major sensor delay in SCS or crash and contact Tom Steptka with the findings. 1450 ~ Multibeam computer restarted itself because of an automatic update that was being forced onto it over the network. ET's changed the automatic update option from "user defined" to "disabled" so that this will not happen again in the future. The ET's will make sure that the same has been done for the other acquisition machines, namely for the SCS servers, the EA600, and the Knudsen subbottom profiler. Once the multibeam acquisition machine and SIS had been restarted, an error message came up saying that there was a problem with the grid engine and that SIS needed to be restarted. Both the computer and SIS were restarted and the error message came up again and the grid was only showing real time coverage with no history. It was decided to carry on with the transit for now and wait until there was more time to reset the whole multibeam system and troubleshoot further.

24 September, **2009**

Continue transit. During daily 1215 CTD, the multibeam was completely shut down and SIS was restarted after a few minutes, while keeping the TRU off and the simulator was run as a troubleshooting method to try and reset SIS. After a few minutes of running simulator, stopped it and closed SIS. Restarted TRU and SIS with no error message and grid displayed normally after that.

25 September, **2009**

Arrive at wrecks sites off Western coast of O'ahu. 0430 ~ begin mapping operations of two wreck sites and one linear feature to test the Yaw once again to troubleshoot the ribbing anomaly.

26 September, 2009

Arrive at Ford Island in Honolulu, HI. End of cruise.

6. Tables of data files collected

Table 4: XBT / CTD locations

Date (GMT)	Time (GMT)	XBT/CTD Filename	Latitude (DD)	Longitude (DD)	Remarks
09122009	23:21:00	XBT_091209_01			Transit to survey
			21.2295613N	157.6124348W	grounds
09132009	07:20:33	XBT_091309_02	21.2872883N	158.5056315W	Transit
09132009	10:08:21	XBT_091309_03	21.2887898N	159.0079753W	Transit
09132009	16:05:58	XBT_091309_04	21.2920655N	160.0957356W	Transit
09132009	22:45:40	XBT_091309_05	21.397815N	161.1557128W	Transit

09142009	04:21:11	XBT_091409_06	21.6344726N	162.2779785W	Transit
09142009		XBT_091409_07			Bad Cast
09142009	10:05:38	XBT_091409_08	21.8391113N	163.2793456W	Transit
09142009	16:04:27	XBT_091409_09	22.0548583N	164.3395508W	Transit
09142009	21:44:34	XBT_091409_10	22.2532755N	165.3616536W	Transit
09152009	02:39:02	XBT_091509_11	22.4104085N	166.2650065W	Patch Test
09152009	14:28:19	XBT_091509_12	22.3726928N	166 19.91992W	Patch Test
09152009	20:35:00	XBT_091509_13	22.475293N	166 25.22461W	Yaw Correction
09162009	04:01:00	XBT_091509_14			Bad Cast
09162009	04:29:25	XBT_091609_15	21.8812175N	167.17356766 W	Survey
09162009	20:36:13	XBT_091609_16	20.546927833N	169.26259766 W	Survey, cast ok
09162009	22:32:25	CTD_091609_01	20.3725N	169.52966666 W	800 m
09172009	05:03:17	XBT_091709_17	19.280666667N	170.36273333 W	Lat, Lon approx.
09172009	10:16:10	XBT_091709_18	19.35324N	171.13726W	Lat, Lon approx.
09172009	16:04:23	XBT_091709_19	18 52.181N	172.06091W	Lat, Lon approx.
09172009	22:16:00	CTD_090709_02	19.402167 N	171.514500W	800 m
09182009	04:01:00	XBT_091809_20	19.76511	170.84673333 W	Survey, Nav.OK
09182009	10:07:08	XBT_091809_21	20.221N	170.49582666 W	Lat, Lon approx.
09182009	16:02:58	XBT_091809_22	20.221N	170.49582666 W	Survey
09182009	16:02:58	XBT_091809_22	19.641896667N	171.51680666 W	Survey
09182009	23:15:00	CTD_091809_03	19.3648N	172.26458333 W	800 m
09192009	04:20:48	XBT_091909_23	19.864815333N	171.754362W	Survey
09192009	10:06:31	XBT_091909_24	20.405670167N	171.03258466 W	Survey
09192009	16:04:36	XBT_091909_25			Bad Cast
09192009	16:12:12	XBT_091909_26	20.9908325N	170.4855795W	Survey
09192009	23:05:00	CTD_091909_04	20.78716N	171.83166666 W	800 m
09202009	04:05:05	XBT_092009_27	20.487677N	172.34990233 W	Survey
09202009	10:04:43	XBT_092009_28	20.488421667N	172.3477865W	Survey
09202009	16:06:12	XBT_092009_29	20.2333N	172.13166666 W	Survey
09202009	21:21:13	XBT_092009_30	20.353678333N	171.78697916 W	After CTD 4200m

09202009	21:35:00	CTD_092009_05	20.34188 N	171.7821W	4200 m
09212009	04:05:35	XBT_092109_31		171.22255866	Survey
			19.489717667N	W	
09212009	10:08:21	XBT_092109_32		170.69931633	Survey
			18.7085775N	W	
09212009	16:04:04	XBT_092109_33	18.971246333N	169.8781575W	Survey
09212009	22:28:00	CTD_092109_06	19.3915N	168.975W	800 m
09212009	22:36:55	XBT_092109_34	19.393491667N	168.97653W	NOT APPLIED,
			19.39349100/1	100.97033 W	CTD QC
09222009	04:04:53	XBT_092209_35	19.690505N	168.3212565W	Survey
09222009	10:06:53	XBT_092209_36		167.55735683	Transit
			20.161750N	W	
09222009	16:07:58	XBT_092209_37	20.634303833N	166.835975W	Transit
09222009	23:24:00	CTD_092209_07	20.7300N	166.4850W	800 m
09232009	04:07:24	XBT_092309_38		166.91298833	Transit
			20.662083N	W	
09232009	10:05:06	XBT_092309_39		166.02268883	Transit
			20.952140333N	W	
09232009	16:04:16	XBT_092309_40		165.06917316	Transit
			21.323803667N	W	
09232009	23:40:00	CTD_092309_08	21.5900N	164.075500W	800 m
09242009	04:13:49	XBT_092409_41	21.7171875N	163.323177W	Transit
092409	10:07:40	XBT_092409_42		162.39762366	Transit
			21.538635333N	W	
092409	16:02:44	XBT_092409_43		161.44794916	Transit
			21.355196167N	W	
092409	23:28:00	CTD_092409_09	21.207500N	160.433333W	800 m
092509	04:06:07	XBT_092509_44		159.70478516	Transit
			21.208158333N	W	
092509	10:07:08	XBT_092509_45	21.210355667N	158.753418W	Transit
092509	14:10:31	XBT_092509_46		158.40883783	Transit (SVP file
			21.374833167N	W	applied to Yaw Test)

Table 5: Multibeam files collected during the cruise:

Cruise Day No.	Date (GMT)	File Name	Location	Survey Name	Remarks
1	091209	0000_20090912_214507_EX	Transit	EX0909_2_Transit	
2	091309	0001_20090913_040638_EX	Transit	EX0909_2_Transit	
2	091309	0002_20090913_100644_EX	Transit	EX0909_2_Transit	
2	091309	0003_20090913_160644_EX	Transit	EX0909_2_Transit	
2	091309	0004_20090913_191844_EX	Transit	EX0909_2_Transit	
3	091409	0005_20090914_000108_EX	Transit	EX0909_2_Transit	
3	091409	0006_20090914_060107_EX	Transit	EX0909_2_Transit	

3	r .	ı	T		1	T T
4	3	091409	0007_20090914_120110_EX	Transit	EX0909_2_Transit	
Second S		091409	0008_20090914_180115_EX	Transit	EX0909_2_Transit	
1	4	091509	0009_20090915_000111_EX	Transit	EX0909_2_Transit	
4					EX0909_2_PatchTest	
	-	-	-	-	(see table below)	
Company	4	091509	0000_20090915_183202_EX	Survey	EX0909_NeckerRidge2	
See table below Yaw Correction			0001_20090915_20064_EX	Survey	EX0909_NeckerRidge2	
Survey					EX0909_2_PatchTest	Vary Correction
5 091609 0003_2009016_00008_EX Survey EX0909_NeckerRidge2 Line cut at 3 hours? 5 091609 0004_20090916_060005_EX Survey EX0909_NeckerRidge2 Line cut at 3 hours? 5 091609 0006_20090916_103035_EX Survey EX0909_NeckerRidge2 5 091609 0006_20090916_103216_EX Survey EX0909_NeckerRidge2 5 091609 0007_20090916_112543_EX Survey EX0909_NeckerRidge2 5 091609 0009_20090916_112751_EX Survey EX0909_NeckerRidge2 5 091609 0010_20090916_112751_EX Survey EX0909_NeckerRidge2 5 091609 0011_2009016_180858_EX Survey EX0909_NeckerRidge2 6 091609 0012_20090916_191853_EX Survey EX0909_NeckerRidge2 5 091609 0012_20090916_233127_EX Survey EX0909_NeckerRidge2 Break for CTD 5 091609 0014_20090917_053129_EX Survey EX0909_NeckerRidge2 Break for CTD 6 091709 0016_20090917_06130_EX S	_	_	-	-	(see table below)	raw Correction
5 091609 0004_20090916_060005_EX Survey EX0909_NeckerRidge2 Line cut at 3 hours? 5 091609 0005_20090916_090305_EX Survey EX0909_NeckerRidge2 5 091609 0006_20090916_104732_EX Survey EX0909_NeckerRidge2 5 091609 0007_20090916_105216_EX Survey EX0909_NeckerRidge2 5 091609 0008_20090916_112543_EX Survey EX0909_NeckerRidge2 5 091609 0010_20090916_112751_EX Survey EX0909_NeckerRidge2 5 091609 0011_2009016_118751_EX Survey EX0909_NeckerRidge2 5 091609 0012_20090916_191853_EX Survey EX0909_NeckerRidge2 5 091609 0012_20090916_21853_EX Survey EX0909_NeckerRidge2 Break line to pick up glass float 5 091609 0012_20090916_233127_EX Survey EX0909_NeckerRidge2 Break for CTD 5 091609 0015_20090917_053129_EX Survey EX0909_NeckerRidge2 Survey 6 091709 0016_20090917_121306_EX	4	091509	0002_20090915_231400_EX	Survey	EX0909_NeckerRidge2	Resume Survey
5 091609 0005_20090916_090305_EX Survey EX0909_NeckerRidge2 5 091609 0006_20090916_104732_EX Survey EX0909_NeckerRidge2 5 091609 0007_20090916_105216_EX Survey EX0909_NeckerRidge2 5 091609 0008_20090916_112543_EX Survey EX0909_NeckerRidge2 5 091609 0010_20090916_112751_EX Survey EX0909_NeckerRidge2 5 091609 0011_2009016_180858_EX Survey EX0909_NeckerRidge2 5 091609 0012_20090916_191853_EX Survey EX0909_NeckerRidge2 Break line to pick up glass float 5 091609 0012_20090916_191853_EX Survey EX0909_NeckerRidge2 Break for CTD 5 091609 0014_20090916_233127_EX Survey EX0909_NeckerRidge2 Break for CTD 6 091709 0015_20090917_053129_EX Survey EX0909_NeckerRidge2 New area, second part of survey 6 091709 0018_20090917_121306_EX Survey EX0909_NeckerRidge2 Survey 6 091709	5	091609	0003_20090916_000008_EX	Survey	EX0909_NeckerRidge2	
5 091609 0006_20090916_104732_EX Survey EX0909_NeckerRidge2 5 091609 0007_20090916_105216_EX Survey EX0909_NeckerRidge2 5 091609 0008_20090916_112543_EX Survey EX0909_NeckerRidge2 5 091609 0009_20090916_112751_EX Survey EX0909_NeckerRidge2 5 091609 0011_2009016_180858_EX Survey EX0909_NeckerRidge2 5 091609 0011_2009016_180858_EX Survey EX0909_NeckerRidge2 Break line to pick up glass float 5 091609 0012_20090916_191853_EX Survey EX0909_NeckerRidge2 Resume survey 5 091609 0012_20090916_233127_EX Survey EX0909_NeckerRidge2 Break for CTD 5 091609 0014_20090916_233127_EX Survey EX0909_NeckerRidge2 Break for CTD 6 091709 0015_20090917_053129_EX Survey EX0909_NeckerRidge2 Survey 6 091709 0018_20090917_161306_EX Survey EX0909_NeckerRidge2 Survey 6 091709 <td>5</td> <td>091609</td> <td>0004_20090916_060005_EX</td> <td>Survey</td> <td>EX0909_NeckerRidge2</td> <td>Line cut at 3 hours?</td>	5	091609	0004_20090916_060005_EX	Survey	EX0909_NeckerRidge2	Line cut at 3 hours?
5 091609 0007_20090916_105216_EX Survey EX0909_NeckerRidge2 5 091609 0008_20090916_112543_EX Survey EX0909_NeckerRidge2 5 091609 0010_20090916_112751_EX Survey EX0909_NeckerRidge2 5 091609 0011_2009016_112751_EX Survey EX0909_NeckerRidge2 5 091609 0011_2009016_180858_EX Survey EX0909_NeckerRidge2 5 091609 0012_2009016_191853_EX Survey EX0909_NeckerRidge2 5 091609 0012_20090916_233127_EX Survey EX0909_NeckerRidge2 Break line to pick up glass float 6 091609 0014_20090916_233127_EX Survey EX0909_NeckerRidge2 Break for CTD 5 091609 0014_20090917_053129_EX Survey EX0909_NeckerRidge2 Survey 6 091709 0016_20090917_061300_EX Survey EX0909_NeckerRidge2 Survey 6 091709 0017_20090917_16160_EX Survey EX0909_NeckerRidge2 Survey 6 091709 0018_20090917_175411_EX <td></td> <td>091609</td> <td>0005_20090916_090305_EX</td> <td>Survey</td> <td>EX0909_NeckerRidge2</td> <td></td>		091609	0005_20090916_090305_EX	Survey	EX0909_NeckerRidge2	
5 091609 0008_20090916_112543_EX Survey EX0909_NeckerRidge2 5 091609 0010_20090916_112751_EX Survey EX0909_NeckerRidge2 5 091609 0010_20090916_112751_EX Survey EX0909_NeckerRidge2 5 091609 0011_2009016_180858_EX Survey EX0909_NeckerRidge2 Break line to pick up glass float 5 091609 00012_20090916_21835_EX Survey EX0909_NeckerRidge2 Resume survey 5 091609 00013_20090916_223359_EX Survey EX0909_NeckerRidge2 Break for CTD 5 091609 0014_20090916_233127_EX Survey EX0909_NeckerRidge2 Break for CTD 6 091709 0015_20090917_053129_EX Survey EX0909_NeckerRidge2 Survey 6 091709 0016_20090917_061300_EX Survey EX0909_NeckerRidge2 Survey 6 091709 0017_20090917_121306_EX Survey EX0909_NeckerRidge2 Survey 6 091709 0012_20090917_121306_EX Survey EX0909_NeckerRidge2 Turn Line <td>5</td> <td>091609</td> <td>0006_20090916_104732_EX</td> <td>Survey</td> <td>EX0909_NeckerRidge2</td> <td></td>	5	091609	0006_20090916_104732_EX	Survey	EX0909_NeckerRidge2	
5 091609 0009_20090916_112751_EX Survey EX0909_NeckerRidge2 5 091609 0010_20090916_112751_EX Survey EX0909_NeckerRidge2 5 091609 0011_2009016_180858_EX Survey EX0909_NeckerRidge2 Break line to pick up glass float up glass float up glass float 5 091609 0012_20090916_191853_EX Survey EX0909_NeckerRidge2 Break for CTD 5 091609 0014_20090916_220359_EX Survey EX0909_NeckerRidge2 Break for CTD 5 091609 0014_20090916_233127_EX Survey EX0909_NeckerRidge2 Survey 6 091709 0015_20090917_053129_EX Survey EX0909_NeckerRidge2 Survey 6 091709 0016_20090917_061300_EX Survey EX0909_NeckerRidge2 Survey 6 091709 0016_20090917_121306_EX Survey EX0909_NeckerRidge2 Survey 6 091709 0018_20090917_161841_EX Survey EX0909_NeckerRidge2 Turn Line 6 091709 0021_20090917_161841_EX Survey EX0909_Nec		091609	0007_20090916_105216_EX	Survey	EX0909_NeckerRidge2	
5 091609 0010_20090916_112751_EX Survey EX0909_NeckerRidge2 Break line to pick up glass float 5 091609 0012_20090916_191853_EX Survey EX0909_NeckerRidge2 Break line to pick up glass float 5 091609 0012_20090916_20359_EX Survey EX0909_NeckerRidge2 Resume survey 5 091609 0014_20090916_233127_EX Survey EX0909_NeckerRidge2 Survey 6 091709 0015_20090917_053129_EX Survey EX0909_NeckerRidge2 New area, second part of survey 6 091709 0016_20090917_061300_EX Survey EX0909_NeckerRidge2 Survey 6 091709 0017_20090917_121306_EX Survey EX0909_NeckerRidge2 Survey 6 091709 0018_20090917_161621_EX Survey EX0909_NeckerRidge2 Survey 6 091709 0019_20090917_161841_EX Survey EX0909_NeckerRidge2 Turn Line 6 091709 0021_20090917_255134_EX Survey EX0909_NeckerRidge2 Survey 6 091709 0022_2009091		091609	0008_20090916_112543_EX	Survey	EX0909_NeckerRidge2	
5 091609 0011_2009016_180858_EX Survey EX0909_NeckerRidge2 Break line to pick up glass float 5 091609 0012_20090916_191853_EX Survey EX0909_NeckerRidge2 Resume survey 5 091609 00013_20090916_220359_EX Survey EX0909_NeckerRidge2 Break for CTD 5 091609 0014_20090916_233127_EX Survey EX0909_NeckerRidge2 Survey 6 091709 0015_20090917_061300_EX Survey EX0909_NeckerRidge2 New area, second part of survey 6 091709 0016_20090917_161630_EX Survey EX0909_NeckerRidge2 Survey 6 091709 0017_20090917_161621_EX Survey EX0909_NeckerRidge2 Turn Line 6 091709 0018_20090917_161621_EX Survey EX0909_NeckerRidge2 Turn Line 6 091709 0019_20090917_161841_EX Survey EX0909_NeckerRidge2 Survey 6 091709 0022_20090917_25134_EX Survey EX0909_NeckerRidge2 Survey 6 091709 0021_20090918_000006_EX		091609	0009_20090916_112751_EX	Survey	EX0909_NeckerRidge2	
S	5	091609	0010_20090916_112751_EX	Survey	EX0909_NeckerRidge2	
S	5	001600	0011 2000016 190959 EV	Curvov	EX0909_NeckerRidge2	Break line to pick
5 091609 00013_20090916_220359_EX Survey EX0909_NeckerRidge2 Break for CTD 5 091609 0014_20090916_233127_EX Survey EX0909_NeckerRidge2 Survey 6 091709 0015_20090917_053129_EX Survey EX0909_NeckerRidge2 New area, second part of survey 6 091709 0016_20090917_061300_EX Survey EX0909_NeckerRidge2 Survey 6 091709 0017_20090917_121306_EX Survey EX0909_NeckerRidge2 Survey 6 091709 0018_20090917_161621_EX Survey EX0909_NeckerRidge2 Survey 6 091709 0019_20090917_161841_EX Survey EX0909_NeckerRidge2 Survey 6 091709 0020_20090917_174411_EX Survey EX0909_NeckerRidge2 Survey 6 091709 0021_20090917_25134_EX Survey EX0909_NeckerRidge2 Survey 7 091809 0024_2009918_060010_EX Survey EX0909_NeckerRidge2 Survey 7 091809 0025_20090918_08062_EX Survey EX090	3	091009	0011_2009010_180838_EA	Survey		up glass float
5 091609 0014_20090916_233127_EX Survey EX0909_NeckerRidge2 Survey 6 091709 0015_20090917_053129_EX Survey EX0909_NeckerRidge2 New area, second part of survey 6 091709 0016_20090917_061300_EX Survey EX0909_NeckerRidge2 Survey 6 091709 0017_20090917_161621_EX Survey EX0909_NeckerRidge2 Survey 6 091709 0019_20090917_161621_EX Survey EX0909_NeckerRidge2 Turn Line 6 091709 0019_20090917_161621_EX Survey EX0909_NeckerRidge2 Survey 6 091709 0019_20090917_161621_EX Survey EX0909_NeckerRidge2 Turn Line 6 091709 0020_20090917_174411_EX Survey EX0909_NeckerRidge2 Turn Line 6 091709 0021_20090918_EX Survey EX0909_NeckerRidge2 Survey 7 091809 0022_20090918_00006_EX Survey EX0909_NeckerRidge2 Survey 7 091809 0024_20099918_080622_EX Survey EX0909_Ne		091609	0012_20090916_191853_EX	Survey	EX0909_NeckerRidge2	Resume survey
6 091709 0015_20090917_053129_EX Survey EX0909_NeckerRidge2 New area, second part of survey 6 091709 0016_20090917_061300_EX Survey EX0909_NeckerRidge2 Survey 6 091709 0017_20090917_121306_EX Survey EX0909_NeckerRidge2 Survey 6 091709 0018_20090917_161621_EX Survey EX0909_NeckerRidge2 Turn Line 6 091709 0019_20090917_161841_EX Survey EX0909_NeckerRidge2 Survey 6 091709 0020_20090917_174411_EX Survey EX0909_NeckerRidge2 Turn Line 6 091709 0021_20090917_175028_EX Survey EX0909_NeckerRidge2 Survey 6 091709 0022_20090917_175028_EX Survey EX0909_NeckerRidge2 Survey 7 091809 0023_20090918_00006_EX Survey EX0909_NeckerRidge2 Survey 7 091809 0024_20090918_060010_EX Survey EX0909_NeckerRidge2 Survey 7 091809 0025_20090918_081059_EX Survey EX090		091609	00013_20090916_220359_EX	Survey	EX0909_NeckerRidge2	Break for CTD
6 091709 0015_20090917_053129_EX Survey EX0909_NeckerRidge2 Survey 6 091709 0016_20090917_1061300_EX Survey EX0909_NeckerRidge2 Survey 6 091709 0017_20090917_121306_EX Survey EX0909_NeckerRidge2 Survey 6 091709 0018_20090917_161621_EX Survey EX0909_NeckerRidge2 Turn Line 6 091709 0019_20090917_161841_EX Survey EX0909_NeckerRidge2 Survey 6 091709 0020_20090917_174411_EX Survey EX0909_NeckerRidge2 Survey 6 091709 0021_20090917_175028_EX Survey EX0909_NeckerRidge2 Survey 6 091709 0022_20090917_225134_EX Survey EX0909_NeckerRidge2 Survey 7 091809 0023_20090918_000006_EX Survey EX0909_NeckerRidge2 Survey 7 091809 0024_20090918_081059_EX Survey EX0909_NeckerRidge2 Turn Line 7 091809 0025_20090918_093101_EX Survey EX0909_NeckerRidge2	5	091609	0014_20090916_233127_EX	Survey	EX0909_NeckerRidge2	Survey
6 091709 0016_20090917_061300_EX Survey EX0909_NeckerRidge2 Survey 6 091709 0017_20090917_121306_EX Survey EX0909_NeckerRidge2 Survey 6 091709 0018_20090917_161621_EX Survey EX0909_NeckerRidge2 Turn Line 6 091709 0019_20090917_161841_EX Survey EX0909_NeckerRidge2 Survey 6 091709 0020_20090917_174411_EX Survey EX0909_NeckerRidge2 Turn Line 6 091709 0021_20090917_175028_EX Survey EX0909_NeckerRidge2 Turn Line 6 091709 0021_20090917_175028_EX Survey EX0909_NeckerRidge2 Survey 6 091709 0022_20090917_225134_EX Survey EX0909_NeckerRidge2 Survey 7 091809 0023_20090918_000006_EX Survey EX0909_NeckerRidge2 Survey 7 091809 0024_20090918_060010_EX Survey EX0909_NeckerRidge2 Survey 7 091809 0025_20090918_080622_EX Survey EX0909_NeckerRidge2 Survey 7 091809 0026_20090918_080602_EX Survey EX0909_NeckerRidge2 Survey 7 091809 0026_20090918_081059_EX Survey EX0909_NeckerRidge2 Survey 7 091809 0027_20090918_093101_EX Survey EX0909_NeckerRidge2 Survey 7 091809 0028_20090918_093549_EX Survey EX0909_NeckerRidge2 Survey 7 091809 0028_20090918_153550_EX Survey EX0909_NeckerRidge2 Survey 7 091809 0030_20090918_210712_EX Survey EX0909_NeckerRidge2 Survey 8 Survey EX0909_NeckerRidge2 Survey 9 091809 0031_20090918_210834_EX Survey EX0909_NeckerRidge2 Survey 1091809 0031_20090918_210834_EX Survey EX0909_NeckerRidge2 Survey	6	001700	0015 20090917 053129 FX	Survey	EX0909_NeckerRidge2	New area, second
6 091709 0017_20090917_121306_EX Survey EX0909_NeckerRidge2 Survey 6 091709 0018_20090917_161621_EX Survey EX0909_NeckerRidge2 Turn Line 6 091709 0019_20090917_161841_EX Survey EX0909_NeckerRidge2 Survey 6 091709 0020_20090917_174411_EX Survey EX0909_NeckerRidge2 Turn Line 6 091709 0021_20090917_175028_EX Survey EX0909_NeckerRidge2 Survey 6 091709 0022_20090917_225134_EX Survey EX0909_NeckerRidge2 Survey 7 091809 0023_20090918_000006_EX Survey EX0909_NeckerRidge2 Survey 7 091809 0024_20090918_060010_EX Survey EX0909_NeckerRidge2 Survey 7 091809 0025_20090918_080622_EX Survey EX0909_NeckerRidge2 Turn Line 7 091809 0026_20090918_081059_EX Survey EX0909_NeckerRidge2 Survey 7 091809 0027_20090918_09350_EX Survey EX0909_NeckerRidge2			0013_20070717_033127_EX	Burvey		part of survey
6 091709 0018_20090917_161621_EX Survey EX0909_NeckerRidge2 Turn Line 6 091709 0019_20090917_161841_EX Survey EX0909_NeckerRidge2 Survey 6 091709 0020_20090917_174411_EX Survey EX0909_NeckerRidge2 Turn Line 6 091709 0021_20090917_175028_EX Survey EX0909_NeckerRidge2 Survey 6 091709 0022_20090918_25134_EX Survey EX0909_NeckerRidge2 Survey 7 091809 0023_20090918_00006_EX Survey EX0909_NeckerRidge2 Survey 7 091809 0024_20090918_06010_EX Survey EX0909_NeckerRidge2 Survey 7 091809 0025_20090918_080622_EX Survey EX0909_NeckerRidge2 Turn Line 7 091809 0026_20090918_081059_EX Survey EX0909_NeckerRidge2 Survey 7 091809 0027_20090918_093101_EX Survey EX0909_NeckerRidge2 Survey 7 091809 0029_20090918_153550_EX Survey EX0909_NeckerRidge2				Survey		Survey
6 091709 0019_20090917_161841_EX Survey EX0909_NeckerRidge2 Survey 6 091709 0020_20090917_174411_EX Survey EX0909_NeckerRidge2 Turn Line 6 091709 0021_20090917_175028_EX Survey EX0909_NeckerRidge2 Survey 6 091709 0022_20090917_225134_EX Survey EX0909_NeckerRidge2 Survey 7 091809 0023_20090918_00006_EX Survey EX0909_NeckerRidge2 Survey 7 091809 0024_20090918_060010_EX Survey EX0909_NeckerRidge2 Survey 7 091809 0025_20090918_080622_EX Survey EX0909_NeckerRidge2 Turn Line 7 091809 0026_20090918_081059_EX Survey EX0909_NeckerRidge2 Survey 7 091809 0027_20090918_093101_EX Survey EX0909_NeckerRidge2 Turn Line 7 091809 0028_20090918_093549_EX Survey EX0909_NeckerRidge2 Survey 7 091809 0030_20090918_210712_EX Survey EX0909_NeckerRidge2	6				Ŭ	ÿ
6 091709 0020_20090917_174411_EX Survey EX0909_NeckerRidge2 Turn Line 6 091709 0021_20090917_175028_EX Survey EX0909_NeckerRidge2 Survey 6 091709 0022_20090917_225134_EX Survey EX0909_NeckerRidge2 Survey 7 091809 0023_20090918_000006_EX Survey EX0909_NeckerRidge2 Survey 7 091809 0024_20090918_060010_EX Survey EX0909_NeckerRidge2 Survey 7 091809 0025_20090918_080622_EX Survey EX0909_NeckerRidge2 Turn Line 7 091809 0026_20090918_081059_EX Survey EX0909_NeckerRidge2 Survey 7 091809 0027_20090918_093101_EX Survey EX0909_NeckerRidge2 Turn Line 7 091809 0028_20090918_093549_EX Survey EX0909_NeckerRidge2 Survey 7 091809 0030_20090918_153550_EX Survey EX0909_NeckerRidge2 Turn line 7 091809 0031_20090918_21034_EX Survey EX0909_NeckerRidge2				•		
6 091709 0021_20090917_175028_EX Survey EX0909_NeckerRidge2 Survey 6 091709 0022_20090917_225134_EX Survey EX0909_NeckerRidge2 Survey 7 091809 0023_20090918_000006_EX Survey EX0909_NeckerRidge2 Survey 7 091809 0024_20090918_060010_EX Survey EX0909_NeckerRidge2 Survey 7 091809 0025_20090918_080622_EX Survey EX0909_NeckerRidge2 Turn Line 7 091809 0026_20090918_081059_EX Survey EX0909_NeckerRidge2 Survey 7 091809 0027_20090918_093101_EX Survey EX0909_NeckerRidge2 Turn Line 7 091809 0028_20090918_093549_EX Survey EX0909_NeckerRidge2 Survey 7 091809 0029_20090918_153550_EX Survey EX0909_NeckerRidge2 Turn line 7 091809 0030_20090918_210712_EX Survey EX0909_NeckerRidge2 Break line b/c PPS turned off 7 091809 0032_20090918_211256_EX Survey EX0					<u> </u>	
6 091709 0022_20090917_225134_EX Survey EX0909_NeckerRidge2 Survey 7 091809 0023_20090918_000006_EX Survey EX0909_NeckerRidge2 Survey 7 091809 0024_20090918_060010_EX Survey EX0909_NeckerRidge2 Survey 7 091809 0025_20090918_080622_EX Survey EX0909_NeckerRidge2 Turn Line 7 091809 0026_20090918_081059_EX Survey EX0909_NeckerRidge2 Survey 7 091809 0027_20090918_093101_EX Survey EX0909_NeckerRidge2 Turn Line 7 091809 0028_20090918_093549_EX Survey EX0909_NeckerRidge2 Survey 7 091809 0029_20090918_153550_EX Survey EX0909_NeckerRidge2 Survey 7 091809 0030_20090918_210712_EX Survey EX0909_NeckerRidge2 Break line b/c PPS turned off 7 091809 0032_20090918_211256_EX Survey EX0909_NeckerRidge2 Survey 7 091809 0032_20090918_211256_EX Survey EX0909				Survey		
7 091809 0023_20090918_000006_EX Survey EX0909_NeckerRidge2 Survey 7 091809 0024_20090918_060010_EX Survey EX0909_NeckerRidge2 Survey 7 091809 0025_20090918_080622_EX Survey EX0909_NeckerRidge2 Turn Line 7 091809 0026_20090918_081059_EX Survey EX0909_NeckerRidge2 Survey 7 091809 0027_20090918_093101_EX Survey EX0909_NeckerRidge2 Turn Line 7 091809 0028_20090918_093549_EX Survey EX0909_NeckerRidge2 Survey 7 091809 0029_20090918_153550_EX Survey EX0909_NeckerRidge2 Survey 7 091809 0030_20090918_210712_EX Survey EX0909_NeckerRidge2 Break line b/c PPS turned off 7 091809 0031_20090918_211256_EX Survey EX0909_NeckerRidge2 Survey 7 091809 0032_20090918_211256_EX Survey EX0909_NeckerRidge2 Survey 7 091809 0033_20090918_211256_EX Survey EX0909	6	091709	0021_20090917_175028_EX	Survey	EX0909_NeckerRidge2	Survey
7 091809 0024_20090918_060010_EX Survey EX0909_NeckerRidge2 Survey 7 091809 0025_20090918_080622_EX Survey EX0909_NeckerRidge2 Turn Line 7 091809 0026_20090918_081059_EX Survey EX0909_NeckerRidge2 Survey 7 091809 0027_20090918_09310_EX Survey EX0909_NeckerRidge2 Turn Line 7 091809 0028_20090918_093549_EX Survey EX0909_NeckerRidge2 Survey 7 091809 0029_20090918_153550_EX Survey EX0909_NeckerRidge2 Survey 7 091809 0030_20090918_210712_EX Survey EX0909_NeckerRidge2 Break line b/c PPS turned off 7 091809 0031_20090918_211256_EX Survey EX0909_NeckerRidge2 Survey 7 091809 0032_20090918_211256_EX Survey EX0909_NeckerRidge2 Survey 7 091809 0033_20090918_211256_EX Survey EX0909_NeckerRidge2 Survey				Survey		-
7 091809 0025_20090918_080622_EX Survey EX0909_NeckerRidge2 Turn Line 7 091809 0026_20090918_081059_EX Survey EX0909_NeckerRidge2 Survey 7 091809 0027_20090918_093101_EX Survey EX0909_NeckerRidge2 Turn Line 7 091809 0028_20090918_093549_EX Survey EX0909_NeckerRidge2 Survey 7 091809 0029_20090918_153550_EX Survey EX0909_NeckerRidge2 Survey 7 091809 0030_20090918_210712_EX Survey EX0909_NeckerRidge2 Break line b/c PPS turned off 7 091809 0031_20090918_210834_EX Survey EX0909_NeckerRidge2 Break line b/c PPS turned off 7 091809 0032_20090918_211256_EX Survey EX0909_NeckerRidge2 Survey 7 091809 0033_20090918_231052_EX Survey EX0909_NeckerRidge2 Resume Survey					· · · · · · · · · · · · · · · · · · ·	•
7 091809 0026_20090918_081059_EX Survey EX0909_NeckerRidge2 Survey 7 091809 0027_20090918_093101_EX Survey EX0909_NeckerRidge2 Turn Line 7 091809 0028_20090918_093549_EX Survey EX0909_NeckerRidge2 Survey 7 091809 0029_20090918_153550_EX Survey EX0909_NeckerRidge2 Survey 7 091809 0030_20090918_210712_EX Survey EX0909_NeckerRidge2 Break line b/c PPS turned off 7 091809 0032_20090918_211256_EX Survey EX0909_NeckerRidge2 Survey 7 091809 0033_20090918_211256_EX Survey EX0909_NeckerRidge2 Survey 7 091809 0033_20090918_231052_EX Survey EX0909_NeckerRidge2 Resume Survey				•		ÿ
7 091809 0027_20090918_093101_EX Survey EX0909_NeckerRidge2 Turn Line 7 091809 0028_20090918_093549_EX Survey EX0909_NeckerRidge2 Survey 7 091809 0029_20090918_153550_EX Survey EX0909_NeckerRidge2 Survey 7 091809 0030_20090918_210712_EX Survey EX0909_NeckerRidge2 Turn line 7 091809 0031_20090918_210834_EX Survey EX0909_NeckerRidge2 Break line b/c PPS turned off 7 091809 0032_20090918_211256_EX Survey EX0909_NeckerRidge2 Survey 7 091809 0033_20090918_231052_EX Survey EX0909_NeckerRidge2 Resume Survey				Survey	<u> </u>	Turn Line
7 091809 0028_20090918_093549_EX Survey EX0909_NeckerRidge2 Survey 7 091809 0029_20090918_153550_EX Survey EX0909_NeckerRidge2 Survey 7 091809 0030_20090918_210712_EX Survey EX0909_NeckerRidge2 Turn line 7 091809 0031_20090918_210834_EX Survey EX0909_NeckerRidge2 Break line b/c PPS turned off 7 091809 0032_20090918_211256_EX Survey EX0909_NeckerRidge2 Survey 7 091809 0033_20090918_231052_EX Survey EX0909_NeckerRidge2 Resume Survey						ÿ
7 091809 0029_20090918_153550_EX Survey EX0909_NeckerRidge2 Survey 7 091809 0030_20090918_210712_EX Survey EX0909_NeckerRidge2 Turn line 7 091809 0031_20090918_210834_EX Survey EX0909_NeckerRidge2 Break line b/c PPS turned off 7 091809 0032_20090918_211256_EX Survey EX0909_NeckerRidge2 Survey 7 091809 0033_20090918_231052_EX Survey EX0909_NeckerRidge2 Resume Survey				Survey	EX0909_NeckerRidge2	Turn Line
7 091809 0030_20090918_210712_EX Survey EX0909_NeckerRidge2 Turn line 7 091809 0031_20090918_210834_EX Survey EX0909_NeckerRidge2 Break line b/c PPS turned off 7 091809 0032_20090918_211256_EX Survey EX0909_NeckerRidge2 Survey 7 091809 0033_20090918_231052_EX Survey EX0909_NeckerRidge2 Resume Survey				Survey	<u> </u>	Survey
7 091809 0031_20090918_210834_EX Survey EX0909_NeckerRidge2 Break line b/c PPS turned off 7 091809 0032_20090918_211256_EX Survey EX0909_NeckerRidge2 Survey 7 091809 0033_20090918_231052_EX Survey EX0909_NeckerRidge2 Resume Survey		091809		Survey	EX0909_NeckerRidge2	Survey
7 091809 0031_20090918_210834_EX Survey Survey turned off 7 091809 0032_20090918_211256_EX Survey EX0909_NeckerRidge2 Survey 7 091809 0033_20090918_231052_EX Survey EX0909_NeckerRidge2 Resume Survey	7	091809	0030_20090918_210712_EX	Survey		
7 091809 0032_20090918_211256_EX Survey EX0909_NeckerRidge2 Survey 7 091809 0033_20090918_231052_EX Survey EX0909_NeckerRidge2 Resume Survey	7	091809	0031 20090918 21083/ FY	Survey	EX0909_NeckerRidge2	Break line b/c PPS
7 091809 0033_20090918_231052_EX Survey EX0909_NeckerRidge2 Resume Survey						turned off
						-
7 091809 0034-20090918-235957 EX Survey EX0909 NeckerRidge2 Survey					Ŭ	Resume Survey
. 5/1557 555 555 561	7	091809	0034_20090918_235957_EX	Survey	EX0909_NeckerRidge2	Survey

	001000	0025 20000010 002022 EX	-	EMONO N. I. D. I. O.	
8	091909	0035_20090919_002823_EX	Survey	EX0909_NeckerRidge2	Survey
8	091909	0036_20090919_062816_EX	Survey	EX0909_NeckerRidge2	Survey
8	091909	0037_20090919_070208_EX	Survey	EX0909_NeckerRidge2	Survey
8	091909	0038_20090919_130211_EX	Survey	EX0909_NeckerRidge2	Survey
8	091909	0039_20090919_153938_EX	Survey	EX0909_NeckerRidge2	Survey.
8	091909	0040_20090919_154221_EX	Survey	EX0909_NeckerRidge2	Survey
8	091909	0041_20090919_182357_EX	Survey	EX0909_NeckerRidge2	Turn line, same
0	001000			EM0000 M 1 D:1 3	survey line
8	091909	0042_20090919_231617_EX	Survey	EX0909_NeckerRidge2	Resume Survey
9	092009	0043_20090920_000004_EX	Survey	EX0909_NeckerRidge2	Survey
9	092009	0044_20090920_060005_EX	Survey	EX0909_NeckerRidge2	Survey
9	092009	0045_20090920_083624_EX	Survey	EX0909_NeckerRidge2	Turn line
9	092009	0046_20090920_084808_EX	Survey	EX0909_NeckerRidge2	Survey
9	092009	0047_20090920_101204_EX	Survey	EX0909_NeckerRidge2	Survey
9	092009	0048_20090920_104419_EX	Survey	EX0909_NeckerRidge2	Turn Line
9	092009	0049_20090920_104528_EX	Survey	EX0909_NeckerRidge2	Survey
9	092009	0050_20090920_164527_EX	Survey	EX0909_NeckerRidge2	Survey
9	092009	0051_20090920_215028_EX	Survey	EX0909_NeckerRidge2	Resume survey
9	092009	0052_20090920_235955_EX	Survey	EX0909_NeckerRidge2	Survey
10	092109	0053_20090921_055954_EX	Survey	EX0909_NeckerRidge2	Survey
10	092109	0054_20090921_104918_EX	Survey	EX0909_NeckerRidge2	Turn Line
10	092109	0055_20090921_105222_EX	Survey	EX0909_NeckerRidge2	Survey
10	092109	0056_20090921_165219_EX	Survey	EX0909_NeckerRidge2	Survey
10	002100	0010 20000021 222210 EV	T	EX0909_2_Transit	Changed survey to
10	092109	0010_20090921_233218_EX	Transit		transit
10	092109	0011_20090921_000121_EX	Transit	EX0909_2_Transit	Transit
11	092209	0012_20090922_060127_EX	Transit	EX0909_2_Transit	Transit
11	092209	0013_20090922_091556_EX	Transit	EX0909_2_Transit	Turn
11	092209	0014_20090922_092004_EX	Transit	EX0909_2_Transit	Transit
11	092209	0015 20090922 112616 EX	Transit	EX0909 2 Transit	Turn
11	092209	0016_20090922_113029_EX	Transit	EX0909_2_Transit	Transit
11	092209	0017 20090922 173030 EX	Transit	EX0909 2 Transit	Transit
11	092209	0018_20090922_200444_EX	Transit	EX0909_2_Transit	Turn
				EX0909_2_Transit	Short transit line +
11	092209	0019_20090922_200957_EX	Transit		turn
11	092209	0020 20090922 203119 EX	Transit	EX0909_2_Transit	Transit, ship moved
					1000m stbd
11	092209	0021_20090922_232417_EX	Transit	EX0909_2_Transit	Resume transit
11	092209	0022_20090922_232955_EX	Transit	EX0909_2_Transit	Transit
12	092309	0023_20090923_023822_EX	Transit	EX0909_2_Transit	Turn line
12	092309	0024_20090923_024037_EX	Transit	EX0909_2_Transit	Transit, Across
					ridge
12	092309	0025_20090923_031306_EX	Transit	EX0909_2_Transit	Turn line
12	092309	0026_20090923_031543_EX	Transit	EX0909_2_Transit	Transit, Up ridge

12	092309	0027_20090923_082007_EX	Transit	EX0909_2_Transit	Turn
12	092309	0028_20090923_082408_EX	Transit	EX0909_2_Transit	Transit across ridge
12	092309	0029_20090923_084217_EX	Transit	EX0909_2_Transit	Turn
12	092309	0030_20090923_084646_EX	Transit	EX0909_2_Transit	Transit
12	092309	0031_20090923_144638_EX	Transit	EX0909_2_Transit	Transit
12	092309	0032_20090923_171844_EX	Transit	EX0909_2_Transit	Transit
12	092309	0033_20090923_230838_EX	Transit	EX0909_2_Transit	Resume transit after CTD#8
12	092309	0034_20090924_000000_EX	Transit	EX0909_2_Transit	Transit
12	092309	0035_20090924_005421_EX	Transit	EX0909_2_Transit	Break line after restart SIS
12	092309	0036_20090924_013223_EX	Transit	EX0909_2_Transit	Turn
12	092309	0037_20090924_013756_EX	Transit	EX0909_2_Transit	Transit
13	092409	0038_20090924_030105_EX	Transit	EX0909_2_Transit	Turn
13	092409	0039_20090924_031201_EX	Transit	EX0909_2_Transit	Transit
13	092409	0040_20090924_033552_EX	Transit	EX0909_2_Transit	Turn
13	092409	0041_20090924_033807_EX	Transit	EX0909_2_Transit	Transit
13	092409	0042_20090924_093805_EX	Transit	EX0909_2_Transit	Transit
13	092409	0043_20090924_153810_EX	Transit	EX0909_2_Transit	Transit
13	092409	0044_20090924_203516_EX	Transit	EX0909_2_Transit	Transit
13	092409	0045_20090924_231545_EX	Transit	EX0909_2_Transit	Resume transit after CTD#9
14	092509	0046_20090925_000002_EX	Transit	EX0909_2_Transit	Transit
14	092509	0047_20090925_055959_EX	Transit	EX0909_2_Transit	Transit
14	092509	0048_20090925_120004_EX	Transit	EX0909_2_Transit	Transit
14	092509	0049_20090925_125514_EX	Transit	EX0909_2_Transit	Turn Line
14	092509	0050_20090925_125953_EX	Transit	EX0909_2_Transit	Transit
14	092509	0051_20090925_142720_EX	Transit	EX0909_2_Transit	Transit to Yaw Test
14	092509	0052_20090925_143334_EX	Transit	EX0909_2_Transit	Transit to Yaw Test
14	092509	0053_20090925_143418_EX	Survey	EX0909_2_Transit	Start of Yaw Test
14	092509	0054_2009025_145644_EX	Survey	EX0909_2_Transit	Yaw Test Turn Line
14	092509	0055_20090925_145853_EX	Survey	EX0909_2_Transit	Yaw Test
14	092509	0056_20090925_150745_EX	Survey	EX0909_2_Transit	Yaw Test Turn Line
14	092509	0057_20090925_151046_EX	Survey	EX0909_2_Transit	Yaw Test
14	092509	0058_20090925_153430_EX	Survey	EX0909_2_Transit	Transit to "H" Pattern Wreck
14	092509	0059_20090925_161112_EX	Survey	EX0909 2 Transit	"H" Pattern Wreck
14	092509	0060_20090925_162352_EX	Survey	EX0909_2_Transit	"H" Pattern Wreck Turn Line
14	092509	0061_20090925_162603_EX	Survey	EX0909 2 Transit	"H" Pattern Wreck
				EX0909_2_Transit	"H" Pattern Wreck
14	092509	0062_20090925_163443_EX	Survey		Turn Line
14	092509	0063_20090925_163755_EX	Survey	EX0909_2_Transit	"H" Pattern Wreck

14	092509	0064_20090925_165201_EX	Survey	EX0909_2_Transit	"H" Pattern Wreck Turn Line
14	092509	0065_20090925_165551_EX	Survey	EX0909_2_Transit	"H" Pattern Wreck
14	092509	0066 20090925 170353 EX	Survey	EX0909_2_Transit	"H" Pattern Wreck
14	092309	0000_20090923_170333_EX	Survey		Turn Line
14	092509	0067_20090925_170847_EX	Survey	EX0909_2_Transit	"H" Pattern Wreck

7. Table of Cruise Statistics

Dates	9/12/09 - 09/26/2009
Weather delays	0
Total non-mapping days	1
Total survey mapping days	7
Total transit mapping days	6
Line kilometers of survey	1694 (915 nm)
Beginning draft	13'11"(fwd)14'3.5" (aft)
Average ship speed for survey	9.0 kts

Appendices:

Appendix A: EM 302 PU Parameters

```
#} Position
#// Database Parameters
                                                          #{ Input Formats #// Format input settings.
#// Seafloor Information System
                                                           #* Attitude
                                                                             [0] [0]
#// Kongsberg Maritime AS
                                                           #* MK39 Mod2 Attitude, [0] [0]
#// Saved: 2009.08.28 20:32:34
                                                           #* ZDA Clock
                                                                                [1][1]
                                                           #* HDT Heading
                                                                                 [0] [0]
#// Build info:
                                                           #* SKR82 Heading
                                                                                  [0][0]
#* SIS:
                [Version: 3.6.1, Build: 174,
                                                           #* DBS Depth
                                                                                [1][0]
DBVersion 16.0 CD generated: Tue Nov 11
                                                           #* DBT Depth
                                                                                [1] [0]
15:39:05 2008]
                                                           #* EA500 Depth
                                                                                 [0] [0]
[Fox ver = 1.6.29]
                                                           #* ROV. depth
                                                                                [1] [0]
[db ver = 16, proc = 16.0]
                                                           #* Height, special purp [1] [0]
[OTL = 4.0.-95]
                                                           #* Ethernet AttVel
                                                                                [0] [0]
[ACE ver = 5.5]
                                                          #} Input Formats
[Coin ver = 2.4.4]
[Simage ver = 1.6.2a]
                                                        #} COM1
[Dime ver = DIME v0.9]
[STLPort ver = 513]
                                                        #{ COM2 #// Link settings.
[FreeType ver = 2.1.9]
[TIFF ver = 3.8.2]
                                                          #{ Com. settings #// Serial line parameter
[GeoTIFF ver = 1230]
                                                      settings.
[GridEngine ver = 2.3.0]
                                                           #* Baud rate:
                                                                              [19200]
                                                           #* Data bits
                                                                              [8]
#* Language
                   [3] #// Current language, 1-
                                                           #* Stop bits:
                                                                             [1]
Norwegian, 2-German, 3-English, 4-Spanish
                                                           #* Parity:
                                                                             [NONE]
                                                          #} Com. settings
#* Type
                 [302]
#* Serial no.
                  [101]
                                                          #{ Position #// Position input settings.
#* Number of heads
                      [2]
                                                           #* None
                                                                             [0][1]
#* System descriptor [50331648] #// 03000000
                                                           #* GGK
                                                                              [0][0]
                                                           #* GGA
                                                                              [0][0]
                                                           #* GGA_RTK
                                                                                 [0] [0]
************
                                                           #* SIMRAD90
                                                                                 [0] [0]
*********
                                                          #} Position
#// Installation parameters
                                                          #{ Input Formats #// Format input settings.
                                                           #* Attitude
                                                                             [1][1]
#{ Input Setup #// All Input setup parameters
                                                           #* MK39 Mod2 Attitude, [0] [0]
                                                           #* ZDA Clock
                                                                                [0] [0]
 #{ COM1 #// Link settings.
                                                           #* HDT Heading
                                                                                 [0][0]
                                                           #* SKR82 Heading
                                                                                  [0][0]
   #{ Com. settings #// Serial line parameter
                                                           #* DBS Depth
                                                                                [0][0]
                                                           #* DBT Depth
settings.
                                                                                [0] [0]
     #* Baud rate:
                        [9600]
                                                           #* EA500 Depth
                                                                                 [0] [0]
     #* Data bits
                       [8]
                                                           #* ROV. depth
                                                                                [0] [0]
     #* Stop bits:
                                                           #* Height, special purp [0] [0]
                       [1]
     #* Parity:
                      [NONE]
                                                           #* Ethernet AttVel
                                                                                [0][0]
   #} Com. settings
                                                          #} Input Formats
   #{ Position #// Position input settings.
                                                        #} COM2
     #* None
                       [1] [0]
     #* GGK
                                                        #{ COM3 #// Link settings.
                       [1] [0]
     #* GGA
                       [1][1]
     #* GGA_RTK
                           [1] [0]
```

#* SIMRAD90

[1] [0]

Appendix A

```
#{ Com. settings #// Serial line parameter
                                                             #* DBS Depth
                                                                                  [1] [0]
settings.
                                                             #* DBT Depth
                                                                                  [1] [0]
     #* Baud rate:
                        [4800]
                                                             #* EA500 Depth
                                                                                   [0][0]
     #* Data bits
                                                             #* ROV. depth
                       [8]
                                                                                  [1] [0]
     #* Stop bits:
                       [1]
                                                             #* Height, special purp [1] [0]
     #* Parity:
                       [NONE]
                                                             #* Ethernet AttVel
                                                                                  [0][0]
   #} Com. settings
                                                           #} Input Formats
   #{ Position #// Position input settings.
                                                         #} COM4
     #* None
                       [1][1]
     #* GGK
                                                         #{ UDP2 #// Link settings.
                        [1] [0]
     #* GGA
                        [1][0]
     #* GGA RTK
                           [1][0]
                                                           #{ Com. settings #// Serial line parameter
     #* SIMRAD90
                           [1][0]
                                                       settings.
   #} Position
                                                             #// N/A
                                                           #} Com. settings
   #{ Input Formats #// Format input settings.
     #* Attitude
                       [0] [0]
                                                           #{ Position #// Position input settings.
     #* MK39 Mod2 Attitude, [1] [0]
                                                             #* None
                                                                               [1][1]
     #* ZDA Clock
                                                             #* GGK
                          [0][0]
                                                                                [1][0]
                                                             #* GGA
     #* HDT Heading
                                                                                [1] [0]
                           [1][1]
     #* SKR82 Heading
                                                             #* GGA_RTK
                            [0][0]
                                                                                   [1] [0]
     #* DBS Depth
                                                             #* SIMRAD90
                          [1] [0]
                                                                                   [1] [0]
     #* DBT Depth
                          [1] [0]
                                                           #} Position
     #* EA500 Depth
                           [0] [0]
     #* ROV. depth
                                                           #{ Input Formats #// Format input settings.
                          [1] [0]
     #* Height, special purp [1] [0]
                                                             #* Attitude
                                                                               [0] [0]
                                                             #* MK39 Mod2 Attitude, [0] [0]
     #* Ethernet AttVel
                          [0][0]
                                                             #* ZDA Clock
   #} Input Formats
                                                                                  [0] [0]
                                                             #* HDT Heading
                                                                                    [0] [0]
 #} COM3
                                                             #* SKR82 Heading
                                                                                    [0][0]
                                                             #* DBS Depth
                                                                                  [0][0]
 #{ COM4 #// Link settings.
                                                             #* DBT Depth
                                                                                  [0] [0]
                                                             #* EA500 Depth
                                                                                   [1][0]
   #{ Com. settings #// Serial line parameter
                                                             #* ROV. depth
                                                                                  [0] [0]
settings.
                                                             #* Height, special purp [0] [0]
     #* Baud rate:
                        [9600]
                                                             #* Ethernet AttVel
                                                                                  [0][0]
     #* Data bits
                                                           #} Input Formats
                       [8]
     #* Stop bits:
                       [1]
     #* Parity:
                      [NONE]
                                                         #} UDP2
   #} Com. settings
                                                         #{ UDP3 #// Link settings.
   #{ Position #// Position input settings.
     #* None
                                                           #{ Com. settings #// Serial line parameter
                       [1][1]
     #* GGK
                        [1] [0]
                                                       settings.
     #* GGA
                                                             #// N/A
                        [1] [0]
     #* GGA RTK
                           [1][0]
                                                           #} Com. settings
     #* SIMRAD90
                           [1][0]
                                                           #{ Position #// Position input settings.
   #} Position
                                                             #* None
                                                                               [0][1]
                                                             #* GGK
   #{ Input Formats #// Format input settings.
                                                                                [0][0]
                                                             #* GGA
     #* Attitude
                       [0][0]
                                                                                [0][0]
     #* MK39 Mod2 Attitude, [0] [0]
                                                             #* GGA_RTK
                                                                                    [0] [0]
     #* ZDA Clock
                                                             #* SIMRAD90
                          [0][0]
                                                                                    [0][0]
                                                           #} Position
     #* HDT Heading
                           [0] [0]
     #* SKR82 Heading
                            [0][0]
```

```
#{ Input Formats #// Format input settings.
                                                             #* GGK
                                                                                [0] [0]
     #* Attitude
                       [0] [0]
                                                             #* GGA
                                                                                [0] [0]
     #* MK39 Mod2 Attitude, [0] [0]
                                                             #* GGA RTK
                                                                                   [0][0]
     #* ZDA Clock
                                                             #* SIMRAD90
                          [0][0]
                                                                                    [0][0]
     #* HDT Heading
                           [1] [0]
                                                           #} Position
     ** SKR82 Heading
                            [0][0]
     #* DBS Depth
                                                           #{ Input Formats #// Format input settings.
                          [1][0]
     #* DBT Depth
                                                             #* Attitude
                                                                                [0] [0]
                          [1] [0]
     #* EA500 Depth
                                                             #* MK39 Mod2 Attitude, [0] [0]
                           [0][0]
     #* ROV. depth
                                                             #* ZDA Clock
                          [1][0]
                                                                                  [0][0]
     #* Height, special purp [1] [0]
                                                             #* HDT Heading
                                                                                    [0] [0]
     #* Ethernet AttVel
                                                             #* SKR82 Heading
                          [0] [0]
                                                                                    [0] [0]
   #} Input Formats
                                                             #* DBS Depth
                                                                                  [0] [0]
                                                             #* DBT Depth
                                                                                  [0][0]
 #} UDP3
                                                             #* EA500 Depth
                                                                                   [0][0]
                                                             #* ROV. depth
                                                                                  [0] [0]
                                                             #* Height, special purp [0] [0]
 #{ UDP4 #// Link settings.
                                                             #* Ethernet AttVel
                                                                                  [1] [1]
   #{ Com. settings #// Serial line parameter
                                                           #} Input Formats
settings.
     #// N/A
                                                           #{ Attitude Velocity settings #// Only
   #} Com. settings
                                                       relevant for UDP5 on EM122, EM302 and
                                                       EM710, currently
                                                             #* Attitude 1
   #{ Position #// Position input settings.
                                                                                [1] [1]
     #* None
                       [0][1]
                                                             #* Attitude 2
                                                                                [1][0]
     #* GGK
                        [0] [0]
                                                             #* Use Ethernet 2
                                                                                  [1] [1]
     #* GGA
                        [0] [0]
                                                             #* Port:
                                                                              [5602]
                                                                               [192.168.2.20]
     #* GGA RTK
                           [0][0]
                                                             #* IP addr.:
     #* SIMRAD90
                                                                                 [255.255.255.0]
                           [0][0]
                                                             #* Net mask:
   #} Position
                                                           #} Attitude Velocity settings
   #{ Input Formats #// Format input settings.
                                                         #} UDP5
     #* Attitude
                       [1] [0]
     #* MK39 Mod2 Attitude, [0] [0]
     #* ZDA Clock
                                                         #{ Misc. #// Misc. input settings.
                          [0] [0]
     #* HDT Heading
                                                           #* External Trigger [1] [0]
                           [1] [0]
     #* SKR82 Heading
                                                         #} Misc.
                            [0][0]
     #* DBS Depth
                          [1] [0]
     #* DBT Depth
                                                       #} Input Setup
                          [1][0]
     #* EA500 Depth
                           [0][0]
     #* ROV. depth
                                                       #{ Output Setup #// All Output setup parameters
                          [1][0]
     #* Height, special purp [1] [0]
     #* Ethernet AttVel
                                                         #* PU broadcast enable [1][1]
                          [0][0]
   #} Input Formats
                                                         #* Log watercolumn to s [1] [1]
 #} UDP4
                                                         #{ Host UDP1 #// Host UDP1 Port: 16100
                                                           #{ Datagram subscription #//
 #{ UDP5 #// Link settings.
                                                             #* Depth
                                                                               [0][0]
   #{ Com. settings #// Serial line parameter
                                                             #* Raw range and beam a [0] [0]
                                                             ** Seabed Image
settings.
                                                                                   [0][0]
     #// N/A
                                                             #* Central Beams
                                                                                   [0][0]
   #} Com. settings
                                                             #* Position
                                                                                [0] [0]
                                                             #* Attitude
                                                                               [0][0]
   #{ Position #// Position input settings.
                                                             #* Heading
                                                                                [0][0]
     #* None
                                                             #* Height
                       [0] [0]
                                                                               [0] [0]
```

```
#* Clock
                      [0][0]
                                                            #* Clock
                                                                              [0] [0]
   #* Single beam echosoun [0] [0]
                                                            #* Single beam echosoun [0] [1]
   #* Sound Speed Profile [0] [1]
                                                            ** Sound Speed Profile [0] [1]
   #* Runtime Parameters [0] [1]
                                                            ** Runtime Parameters [0] [0]
                                                            #* Installation Paramet [0] [1]
   #* Installation Paramet [0] [1]
                                                            #* BIST Reply
   #* BIST Reply
                         [0] [1]
                                                                                 [0][0]
   * Status parameters
                         [0] [1]
                                                            * Status parameters
                                                                                  [0] [0]
   #* PU Broadcast
                         [0] [0]
                                                            #* PU Broadcast
                                                                                  [0] [0]
   #* Stave Display
                                                            #* Stave Display
                         [0][0]
                                                                                 [0][0]
                                                            #* Water Column
   #* Water Column
                          [0][0]
                                                                                   [0][0]
   #* Internal, Range Data [0] [0]
                                                            #* Internal, Range Data [0] [0]
   #* Internal, Scope Data [0] [0]
                                                            #* Internal, Scope Data [0] [1]
 #} Datagram subscription
                                                          #} Datagram subscription
#} Host UDP1
                                                        #} Host UDP3
#{ Host UDP2 #// Host UDP2 Port: 16101
                                                        #{ Host UDP4 #// Host UDP4 Port 16103
 #{ Datagram subscription #//
                                                          #{ Datagram subscription #//
   #* Depth
                                                            #* Depth
                      [1][1]
                                                                               [1] [0]
   #* Raw range and beam a [1] [1]
                                                            #* Raw range and beam a [1] [0]
   #* Seabed Image
                                                            #* Seabed Image
                         [1][1]
                                                                                  [1] [0]
   #* Central Beams
                                                            #* Central Beams
                          [1][0]
                                                                                  [1] [0]
   #* Position
                                                            #* Position
                      [1] [1]
                                                                               [1] [0]
   #* Attitude
                                                            #* Attitude
                      [1][1]
                                                                               [1] [0]
   #* Heading
                       [1][1]
                                                            #* Heading
                                                                               [1] [0]
   #* Height
                                                            #* Height
                      [1][1]
                                                                               [1][0]
   #* Clock
                      [1][1]
                                                            #* Clock
                                                                              [1] [0]
   #* Single beam echosoun [1] [1]
                                                            #* Single beam echosoun [1] [0]
                                                            #* Sound Speed Profile [1] [0]
   #* Sound Speed Profile [0] [1]
   ** Runtime Parameters [0] [1]
                                                            #* Runtime Parameters [1] [0]
   #* Installation Paramet [0] [1]
                                                            * Installation Paramet [1] [0]
   #* BIST Reply
                                                            #* BIST Reply
                         [1][1]
                                                                                 [1][0]
   #* Status parameters [0] [1]
                                                            #* Status parameters [1] [0]
   #* PU Broadcast
                                                            #* PU Broadcast
                                                                                  [1] [0]
                         [1] [0]
   #* Stave Display
                                                            #* Stave Display
                         [0][1]
                                                                                 [1] [0]
   #* Water Column
                                                            #* Water Column
                          [0][1]
                                                                                  [1] [0]
                                                            #* Internal, Range Data [1] [0]
   #* Internal, Range Data [1] [0]
   #* Internal, Scope Data [1] [0]
                                                            #* Internal, Scope Data [1] [0]
 #} Datagram subscription
                                                          #} Datagram subscription
#} Host UDP2
                                                        #} Host UDP4
#{ Host UDP3 #// Host UDP3 Port: 16102
                                                        #{ Watercolumn #// Host UDP4 Port 16103
                                                          #{ Datagram subscription #//
 #{ Datagram subscription #//
   #* Depth
                                                            #* Depth
                      [0] [1]
                                                                              [1][0]
                                                            #* Raw range and beam a [1] [0]
   #* Raw range and beam a [0] [0]
   #* Seabed Image
                         [0][0]
                                                            #* Seabed Image
                                                                                  [1] [0]
   #* Central Beams
                         [0][0]
                                                            #* Central Beams
                                                                                  [1] [0]
   #* Position
                      [0][0]
                                                            #* Position
                                                                               [1][0]
   #* Attitude
                                                            #* Attitude
                      [0][1]
                                                                               [1][0]
                                                            #* Heading
   #* Heading
                       [0] [0]
                                                                               [1] [0]
   #* Height
                                                            #* Height
                      [0][1]
                                                                               [1] [0]
```

```
#* Single beam echosoun [1] [0]
                                                        Sensor Roll Scaling:
     #* Sound Speed Profile [1] [0]
                                                           #} COM2
     ** Runtime Parameters [1] [0]
     #* Installation Paramet [1] [0]
                                                         #} Motion Sensor Settings
     #* BIST Reply
                          [1] [0]
     * Status parameters [1] [0]
                                                         #{ Active Sensors #//
     #* PU Broadcast
                                                           #* APS
                                                                             [0] [COM1] #// Position:
                          [1] [0]
                                                                              [2] [COM2] #// Motion:
     #* Stave Display
                                                           #* ARO
                          [1] [0]
     #* Water Column
                                                           #* AHE
                                                                              [2] [COM2] #// Motion:
                           [1][1]
     #* Internal, Range Data [1] [0]
                                                           #* AHS
                                                                              [3] [COM3] #// Heading:
     #* Internal, Scope Data [1] [0]
                                                         #} Active Sensors
   #} Datagram subscription
                                                       #} Settings
 #} Watercolumn
                                                        #{ Locations #// All location parameters
#} Output Setup
                                                         #{ Location offset (m) #//
#{ Clock Setup #// All Clock setup parameters
                                                           #{ Pos, COM1: #//
                                                             #* P1X
 #{ Clock #// All clock settings.
                                                                               [0.00] \# / / Forward (X)
   #* Source:
                      [1] #// External ZDA
                                                             #* P1Y
                                                                               [0.00] #// Starboard (Y)
                                                             #* P1Z
                                                                               [0.00] #// Downward (Z)
Clock
   #* 1PPS Clock Synch. [1] [1]
                                                           #} Pos, COM1:
   #* Offset (sec.):
                      [0]
 #} Clock
                                                           #{ Pos, COM3: #//
                                                             #* P2X
                                                                               [0.00] #// Forward (X)
#} Clock Setup
                                                             #* P2Y
                                                                               [0.00] #// Starboard (Y)
                                                             #* P2Z
                                                                               [0.00] #// Downward (Z)
#{ Settings #// Sensor setup parameters
                                                           #} Pos, COM3:
 #{ Positioning System Settings #// Position
                                                           #{ Pos, COM4/UDP2: #//
related settings.
                                                             #* P3X
                                                                               [0.00] \# / / Forward(X)
                                                             #* P3Y
                                                                               [0.00] #// Starboard (Y)
   #{ COM1 #// Positioning System Ports:
                                                             #* P3Z
                                                                               [0.00] #// Downward (Z)
     #* P1T
                      [1] #// Datagram
                                                           #} Pos, COM4/UDP2:
     #* P1M
                       [0] #// Enable position
motion correction
                                                           #{ TX Transducer: #//
     #* P1D
                       [0.000] #// Position
                                                             #* S1X
                                                                               [6.147] #// Forward (X)
delay (sec.):
                                                             #* S1Y
                                                                               [1.822] #// Starboard (Y)
     #* P1G
                       [WGS84] #// Datum:
                                                             #* S1Z
                                                                               [6.796] #// Downward
                       [1] #// Enable
                                                        (Z)
     #* P1O
     #* Pos. qual. indicator [] #//
                                                           #} TX Transducer:
   #} COM1
                                                           #{ RX Transducer: #//
                                                             #* S2X
 #} Positioning System Settings
                                                                               [2.497] #// Forward (X)
                                                             #* S2Y
                                                                               [2.481] #// Starboard (Y)
 #{ Motion Sensor Settings #// Motion related
                                                             #* S2Z
                                                                               [6.790] #// Downward
settings.
                                                        (Z)
                                                           #} RX Transducer:
   #{ COM2 #// Motion Sensor Ports:
     #* MRP
                        [RP] #// Rotation
                                                           #{ Attitude 1, COM2: #//
(POSMV/MRU)
                                                             #* MSX
                                                                                [0.00] \# / / Forward(X)
     #* MSD
                        [0] #// Motion Delay
                                                             #* MSY
                                                                                [0.00] #// Starboard (Y)
                                                             #* MSZ
                                                                                [0.00] #// Downward
(msec.):
                                                        (Z)
```

#* MAS

[1.00] #// Motion

#* Clock

[1] [0]

```
#} Attitude 1, COM2:
                                                      #{ ROV. Specific #// All ROV specific
                                                      parameters
   #{ Attitude 2, COM3: #//
     #* NSX
                       [0.00] \# / / Forward(X)
                                                       #{ Depth/Pressure Sensor #//
     #* NSY
                       [0.00] #// Starboard (Y)
                                                         #* DSF
                                                                           [1.00] #// Scaling:
     #* NSZ
                       [0.00] #// Downward
                                                         #* DSO
                                                                           [0.00] #// Offset:
(Z)
                                                         #* DSD
                                                                            [0.00] \# // Delay:
   #} Attitude 2, COM3:
                                                         #* DSH
                                                                            [NI] #// Disable Heave
                                                      Sensor
   #{ Waterline: #//
                                                       #} Depth/Pressure Sensor
     #* WLZ
                       [1.838] #// Downward
                                                      #} ROV. Specific
(Z)
   #} Waterline:
                                                      #{ System Parameters #// All system parameters
 #} Location offset (m)
                                                        #{ System Gain Offset #//
#} Locations
                                                         #* GO1
                                                                           [0.0] #// BS Offset (dB)
                                                       #} System Gain Offset
#{ Angular Offsets #// All angular offset
parameters
                                                       #{ Opening angles #//
                                                         #* S1S
                                                                          [0] #// TX Opening angle:
 #{ Offset angles (deg.) #//
                                                         #* S2S
                                                                          [1] #// RX Opening angle:
                                                       #} Opening angles
   #{ TX Transducer: #//
     #* S1R
                      [0.0] #// Roll
                                                      #} System Parameters
     #* S1P
                      [0.00] #// Pitch
     #* S1H
                      [359.98] #// Heading
                                                      *************
   #} TX Transducer:
                                                      **********
   #{ RX Transducer: #//
                                                      #// Runtime parameters
     #* S2R
                      [0.0] #// Roll
     #* S2P
                      [0.00] #// Pitch
     #* S2H
                      [.03] #// Heading
                                                      #{ Sounder Main #//
   #} RX Transducer:
                                                       #{ Sector Coverage #//
   #{ Attitude 1, COM2: #//
     #* MSR
                       [0.00] #// Roll
                                                         #{ Max. angle (deg.): #//
     #* MSP
                       [-0.70] #// Pitch
                                                           #* MPA
                                                                             [70] #// Port
     #* MSG
                                                           #* MSA
                                                                             [70] #// Starboard
                       [0.00] #// Heading
   #} Attitude 1, COM2:
                                                         #} Max. angle (deg.):
   #{ Attitude 2, COM3: #//
                                                         #{ Max. Coverage (m): #//
     #* NSR
                       [0.00] #// Roll
                                                           #* MPC
                                                                             [5000] #// Port
                                                           #* MSC
                                                                             [5000] #// Starboard
     #* NSP
                      [0.00] #// Pitch
     #* NSG
                                                         #} Max. Coverage (m):
                       [0.00] #// Heading
   #} Attitude 2, COM3:
                                                         #* ACM
                                                                            [1] #// Angular Coverage
   #{ Stand-alone Heading: #//
                                                      mode: AUTO
     #* GCG
                       [0.00] #// Heading
                                                         #* BSP
                                                                           [2] #// Beam Spacing:
   #} Stand-alone Heading:
                                                      HIDENS EODIST
 #} Offset angles (deg.)
                                                       #} Sector Coverage
#} Angular Offsets
                                                       #{ Depth Settings #//
                                                         #* FDE
                                                                           [4700] #// Force Depth
                                                      (m)
```

#* MID	[500] #// Min. Depth (m):	
#* MAD	[6000] #// Max. Depth	#{ Normal incidence sector #//
(m):		#* TCA [12] #// Angle from nadir
#* DSM	[0] #// Dual swath mode:	(deg.):
OFF #* DMO	[0] #// Ping Mode:	#} Normal incidence sector
#* PMO AUTO	[0] #// Ping Mode:	
#* FME	[1] #// FM enable	#{ Mammal protection #//
#} Depth Settings	[1] IIII Chaore	#* TXP [0] #// TX power level
, 1		(dB): Max.
#{ Stabilization #//		#* SSR [0] #// Soft startup ramp
#* YPS	[1] #// Pitch stabilization	time (min.):
#* TXA	[3] #// Along Direction	#} Mammal protection
(deg.):		#} Filter and Gains
#{ Yaw Stabiliza	tion #//	#{ Data Cleaning #//
#* YSM	[2] #// Mode: REL.	#* Active rule: [AUTOMATIC1] #//
MEAN HEADING	[2] IIII WIOGE. REE.	#{ AUTOMATIC1 #//
#* YMA	[300] #// Heading:	#* PingProc.maxPingCountRadius
#* HFI	[1] #// Heading filter:	[10]
MEDIUM		#* PingProc.radiusFactor
#} Yaw Stabiliza	tion	[0.050000]
		#* PingProc.medianFactor
#} Stabilization		[1.500000]
#} Sounder Main		#* PingProc.beamNumberRadius
#{ Sound Speed #//		[3] #* PingProc.sufficientPointCount
#{ Sound Speed #//		[40]
#{ Sound Speed at	Transducer #//	#* PingProc.neighborhoodType
#* SHS	[0] #// Source SENSOR	[Elliptical]
#* SST	[14672] #// Sound Speed	#* PingProc.timeRule.use
(dm/sec.):	-	[false]
#* Sensor Offset	(m/sec [0.0] #//	#* PingProc.overhangRule.use
#* Filter (sec.):	[5] #//	[false]
#} Sound Speed at	Transducer	#* PingProc.medianRule.use
#) C 4 C 4		[false]
#} Sound Speed		#* PingProc.medianRule.depthFactor
#{ Filter and Gains #	//	[0.050000] #* PingProc.medianRule.minPointCount
II THE and Sams II	· ·	[6]
#{ Filtering #//		#* PingProc.quantileRule.use
#* SFS	[2] #// Spike Filter	[false]
Strength: MEDIUM		#* PingProc.quantileRule.quantile
#* PEF	[2] #// Penetration Filter	[0.100000]
Strength: MEDIUM	513.W/D	#* PingProc.quantileRule.scaleFactor
#* RGS	[1] #// Range Gate:	[6.000000]
NORMAL #* SLE	[1] #// Clama	#* PingProc.quantileRule.minPointCount
#* SLF #* AEF	[1] #// Slope [1] #// Aeration	[40] #* GridProc.minPoints
#* STF	[1] #// Sector Tracking	π Gridi roc.mini onits
#* IFF	[1] #// Interference	#* GridProc.depthFactor
#} Filtering		[0.200000]
		#* GridProc.removeTooFewPoints
#{ Absorption Coe	fficient #//	[false]
#* ABC	[5.718] #// 31.5 kHz	#* GridProc.surfaceFitting.surfaceDegree
#} Absorption Coe	fficient	[1]

```
#* GridProc.surfaceFitting.tukeyConstant
[6.000000]
   #* GridProc.surfaceFitting.maxIteration
[10]
   #* GridProc.surfaceFitting.convCriterion
[0.010000]
   #* GridProc.surfaceDistanceDepthRule.use
[false]
GridProc.surfaceDistanceDepthRule.depthFactor
[0.050000]
   #* GridProc.surfaceDistancePointRule.use
[false]
GridProc.surfaceDistancePointRule.scaleFactor\\
[1.000000]
   #* GridProc.surfaceDistanceUnitRule.use
[false]
GridProc.surfaceDistanceUnitRule.scaleFactor\\
[1.000000]
   #* GridProc.surfaceDistanceStDevRule.use
[false]
GridProc.surfaceDistanceStDevRule.scaleFactor\\
[2.000000]
   #* GridProc.surfaceAngleRule.use
[false]
   #* GridProc.surfaceAngleRule.minAngle
[20.000000]
   #* SonarProc.use
[false]
   #* SonarProc.gridSizeFactor
[4]
   #* SonarProc.mergerType
[Average]
   #* SonarProc.interpolatorType
[TopHat]
   #* SonarProc.interpolatorRadius
[1]
   #* SonarProc.fillInOnly
[true]
 #} AUTOMATIC1
 #{ Seabed Image Processing #//
   #* Seabed Image Process [1] [0]
 #} Seabed Image Processing
#} Data Cleaning
#{ Advanced param. #//
```

#} Advanced param.